Lincoln Corridor Plan



Neighborhood Advisory Committee

Meeting #2 December 9, 2015 (This page intentionally left blank)

Table of Contents/Agenda

Welcome	1
Project Updates	
Neighborhood Projects	4
Other Construction Projects (2015-16)	11
Art in Public Places-Monuments Project (Discussion).	12
Park Improvement Project (Discussion)	.15
Committee Feedback (Discussion)	21
Next Steps	22
Appendices	

- A. Notes from Meeting #1(5/27/15)
- B. Northside Neighborhoods Celebration Presentation (10/21/15)
- C. Monument Input
- D. Other NAC Member Project Idea Table

Notes

Contact Information:

Amy Lewin, PE, PTP Senior Transportation Planner alewin@fcgov.com (970) 416-2040 Josh Weinberg Interim Neighborhood Administrator jweinberg@fcgov.com (970) 224-6070

(This page intentionally left blank)

Welcome

Thank you again for volunteering and dedicating your time and energy to the implementation of the Neighborhood Projects from the *Lincoln Corridor Plan*. This is the second packet for the Neighborhood Advisory Committee workbooks that will serve as a resource, guide, and reference throughout the implementation of the remaining projects.

This meeting's packet includes a **status update** on the neighborhood projects (including many that have been or are soon to be completed), updates on **other construction projects** in the area, as well as specific activities related to the projects scheduled for implementation in the coming months, including the **neighborhood gateway monuments** and the **park improvements** at the Streets facility.

The appendices include notes from the first meeting (5/27/15), the presentation from the Northside Neighborhoods Historical Celebration event (10/21/15), a summary of input received todate related to the monuments, and an update on the other project ideas mentioned by NAC members at the first meeting (5/27/15).

These handouts will also be made available online so that your neighbors have the opportunity to participate in the process and provide input. We do ask that you talk with your neighbors about their ideas and to help spread the word about these upcoming projects. We highly value your important role in giving and receiving feedback.

Purpose of the Neighborhood Advisory Committee (NAC)

The purpose of the NAC is to help implement the funded short-/midterm projects identified in the Lincoln Corridor Plan. Specific tasks include:

- Answer Key Questions about projects for improved design, community satisfaction and integration of neighborhood values.
- Review neighborhood project plans for understanding and sharing.
- Help incorporate Art in Public Places into identified neighborhood projects.
- Engage other neighborhood residents in discussions about the projects and bring feedback to the committee.

Roles & Expectations

Throughout the two year planning process to implement these neighborhood projects, the Neighborhood Advisory Committee (NAC) should be prepared to explore mutually agreeable solutions for completing the neighborhood projects in a successful manner, benefiting the entire area. We would like to acknowledge that NAC participants will be required to treat each other with dignity and respect while listening to multiple viewpoints and weighing varying priorities. Staff will serve as facilitators and may need to direct conversations to assure that everyone has an opportunity to be heard.

In recognition of these realities, we will work together to identify ground rules that will govern our meetings. The following are additional items that form the basis of NAC.

• We may disagree but we will respect our neighbors and work toward our goals.

- Our neighborhood does not exist in isolation; we are part of the larger community.
- Everyone should feel welcome to share ideas and participate throughout the process.
- There are some 'givens' that we must work within; some projects are straightforward.
- Our ideas and decisions have trade-offs.
- Other issues/needs/desires may come up in discussion; our purpose is not to address those as a part of NAC though resources can be provided for follow-up.

Please sign the project charter if you didn't do so at the first meeting.

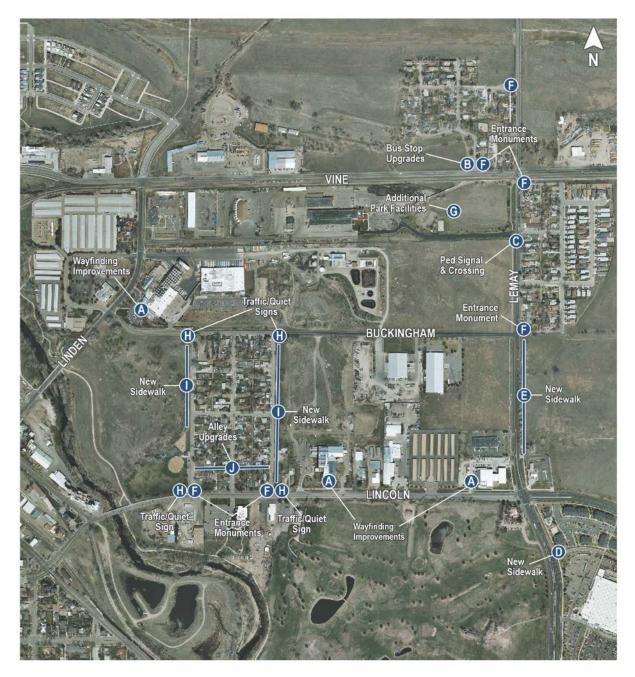
Project Updates

Neighborhood Projects

Project		Timing of	
ID	Description	Implementation	Status
А	Brewery Wayfinding Signs in Buckingham	Summer 2016	
В	Transfort Bus Stop Improvement at Vine/Alta Vista	Fall 2015	New sidewalk complete; bus stop improvement anticipated by early 2016
С	Lemay Push-Button Pedestrian Signal at Streets	Fall 2015	Under construction; anticipated completion: mid- December
D	Lemay New Sidewalk at Walmart	Fall 2015	Complete
E	Lemay Interim Sidewalk between Lincoln Avenue and Buckingham Street	Fall 2016*	
F	Gateway/Interpretive Signage (Entry Monuments) in All Neighborhoods	Fall 2016	Initiated
G	Park Improvements at Streets	Fall 2016	Initiated
Н	Signage Addressing Cut-Through Impacts in Buckingham	Winter 2015	Complete
I	1 st Street New Sidewalk between Lincoln Avenue and Buckingham Street	Fall 2015	Complete
I	3 rd Street New Sidewalk between Lincoln Avenue and Buckingham Street	Fall 2015	Under construction; anticipated completion: mid- December
J	Alley Improvements in Buckingham	Summer 2016	

*When a development is approved in the vicinity of the NW quadrant of Lincoln Avenue and Lemay Avenue the full version of sidewalk will be installed.

Мар



Lincoln Corridor Plan Neighborhood Projects

Project Updates 5

Photos

Alta Vista/Vine Drive - New sidewalk to bus stop



Lemay Avenue at Streets – New push-button pedestrian signal (under construction)





Lemay Avenue at Walmart – New sidewalk





1st Street – New sidewalk



Project Updates 7

3rd Street - New sidewalk (under construction)



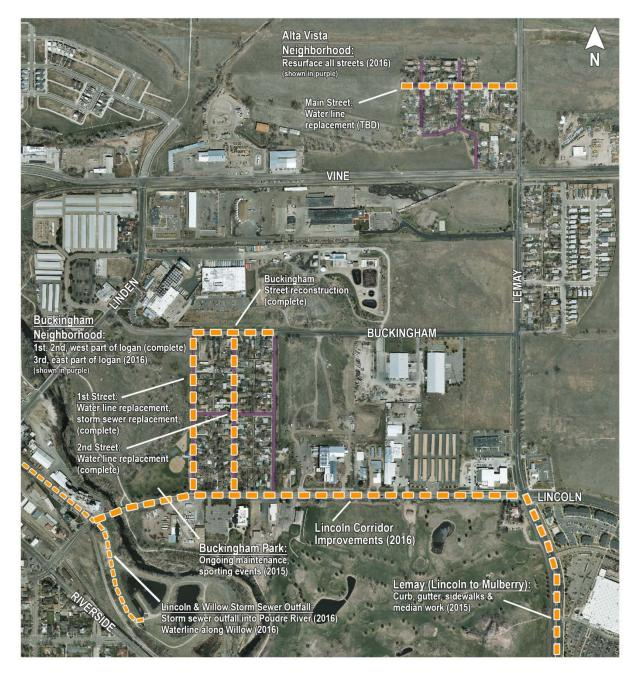
Pedestrian Pavers

With the help of the NAC, we conducted a call for art through the Art in Public Places (APP) Program in August 2015 with the theme related to the history of the Northside Neighborhoods. Ten designs were selected, and six pavers have been constructed and are in the process of being installed in new sidewalks in the area.





Other Construction Projects (2015-2016)



Neighborhood Construction Projects

Art in Public Places— Monuments Project

The intent of the monuments project is to celebrate the history of the neighborhoods through unique monuments, artwork, or signs.

Budget: \$90,000 total (\$30,000 per neighborhood)

The concept presented in the *Lincoln Corridor Plan* was for two gateway monuments for each neighborhood; however, the NAC representatives from each neighborhood can determine the exact number and form of the monuments.

The initial idea is to select an artist through the Art in Public Places (APP) program in early 2016. The selected artist would work directly with NAC members from each neighborhood throughout the process to develop custom designs, with installation anticipated in Fall 2016.

Preliminary Monument Schedule



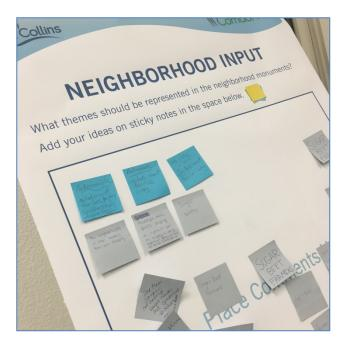
Project Kickoff: Northside Neighborhoods Celebration Event

To kick off the Monuments project, the Northside Neighborhoods Celebration Event was held October 21. Staff from the Museum of Discovery presented highlights of the history of the Buckingham, Andersonville/San Cristo/Via Lopez, and Alta Vista neighborhoods. The event also initiated a campaign to gather input on the history of the neighborhoods and on themes to be reflected in the monuments.



Appendix B includes the presentation from the event.

Input Summary



Input on the monuments was gathered through a variety of methods:

- Post-its at the event
- Hardcopy surveys (in English and Spanish)
- Online
- Interviews

Key themes included:

- Sugar beet industry
- Hispanic heritage
- German-Russian heritage
- Breweries
- Diversity
- Notable families and individuals

APP–Monuments 13

Appendix C includes detailed responses from the input campaign.

Next Steps

- Work with the APP Board and promote a call to artists
- Provide input related to key themes

Key Questions

- **1.**How could we help promote this call to artists?
- 2.How do we select the neighborhood teams to work with the selected artist?

Park Improvement Project

The intent of the park improvement project is to provide additional recreational facilities for the neighborhoods.

Budget: \$150,000 total

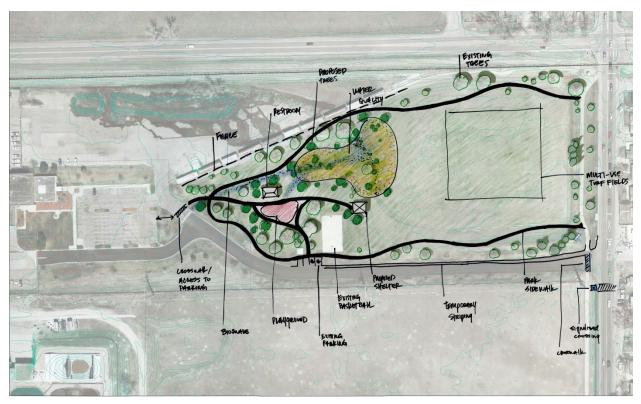
The concept presented in the *Lincoln Corridor Plan* was for park improvements at the Streets facility, combined with a pedestrian crossing improvement on Lemay to facilitate access from the Andersonville neighborhood.

The initial idea is to determine a long-range set of improvements for the site and use the existing budget to cover the first phase of improvements. The Parks department would work directly with the NAC members throughout the process to develop the park design, with the first phase of improvements anticipated in Fall 2016. The timing of the full buildout (i.e., remaining improvements) of the park has yet to be determined

Preliminary Park Improvement Schedule

2015		2016	
	Gather Input	Spring 2016	
		Develop Park Design	Summer 2016
			(Phase 1) Fall 2016

Preliminary Concept



Draft (December 2015)

Key Elements Proposed (Long-Range Plan):

- Playground
- Shelter
- Restroom
- Access to neighborhood, existing parking, and park features
- Drainage improvements
- Multi-use turf field
- Multi-use paths

Other Examples



Overland Park Playground Replacement (2015)

- Replacement cost: \$110,000
- 2-5 and 5-12 age group areas split





Greenbriar Park Playground Replacement (2014)

- Replacement cost: \$94,000
- 2-12 year olds in one structure

Next Steps

- Coordinate site improvements with Streets, Stormwater, and Parks Departments
 - a. Water quality pond design and timing
 - b. Neighborhood access sidewalks
 - c. Develop agreement between Parks and Streets for Operations and Maintenance
- Initiate playground design
- Update Parks and Recreation Policy Plan

Key Questions

- **1.** What do you think of this approach?
- 2. How would you like to be involved in the next steps?

(This page intentionally left blank)

Committee Feedback

One of the main responsibilities of the NAC is to engage other neighborhood residents in discussions about the projects and bring feedback to the committee.

Key Questions

- 1. What are the best ways to engage your neighbors?
- 2. How can City Staff support you?

Next Steps

- □ Share this information with your neighbors
- Review monument input and be prepared to share your thoughts at the next meeting
- □ Release APP Call for Artists for monuments
- We will continue discussion on the monuments and park improvements at the next meeting (tentatively scheduled for February or March 2016)

Appendix A. Notes from Meeting #1 (5/27/15)





Lincoln Corridor Plan (LCP) – Neighborhood Project Implementation Neighborhood Advisory Committee (NAC) Meeting #1 Summary May 27, 2015

NAC Members:

Buckingham

Kari Ahlschwede Betty Aragon-Mitotes Penny Bielawski Micah Davis (absent) Julie Horton Nathan Jensrud (absent) Serena Rusden Travis Slisher Elizabeth Terry Andersonville/San Cristo/Via Lopez Donna Dees (absent) David Devlin Alastair Johnson John Lee LeeAnna Vargas (absent)

Alta Vista Nicole DiPierre

Meeting Agenda:

- Welcome/Introductions
- NAC Overview, Roles, Guidelines
- Neighborhood Project Review
- Art in Public Places Discussion Sidewalk Pavers
- Other Construction Projects
- Outreach/Next Steps

NAC Overview

Staff provided an overview of the Lincoln Corridor Plan background and on-going implementation strategies (binders with handouts were provided at this meeting, and additional materials will be provided to support discussion at future meetings).

The introduction included review of NAC roles, responsibilities and meeting guidelines. Members of the NAC agreed to meeting guidelines and signed the related form as a group.

NAC members provided the following benefits and goals of participating on the committee:

- Get to know neighbors
- Help improve neighborhood
- Get plugged into neighborhood projects
- Strengthen neighborhood keep intact and manage impacts of growth
- Advocate for the neighborhood and find common ground
- Help effect change to benefit neighborhoods
- Preserve historical nature of neighborhoods

Neighborhood Project Review

An overview of the ten Neighborhood Projects was provided (see Attachment 1). A group discussion included comments and questions on the projects, as well as a "parking lot" list of ideas and other potential future projects that may be coordinated separately later based on available funding (see Attachment 2). The priority projects indicated by NAC members in discussion include:

- Safe pedestrian crossing signal (Project C)
- All sidewalk projects (D, E, I)
- Honoring history of area (F)
- Paved alley in Buckingham (J)
- Park improvements at Streets Detention area (G)

Art in Public Places Discussion – Sidewalk Pavers

A description and overview of the Art in Public Places Program (APP) was provided, including an opportunity for incorporating APP pavers with the neighborhood sidewalks projects. The group discussion is summarized below:

- 1. Do you like the idea of incorporating the paver project into the sidewalks?
- The group supported the idea for incorporating art pavers into proposed new neighborhood sidewalks
- The group supported a focus on the history and cultural significance of neighborhoods as a theme for art project (e.g., similar to Linden enhancements with a "sugar beet" theme)
- In addition to pavers, consider plaques where appropriate
- To support the art pavers, provide background on the history of the area, such as information from the Museo de las Tres Colonias, as well as other sources related to the Russian and German heritage in the area (*Betty and Nicole will help with this task*)

- 2. Is the preference to have a neighborhood-specific call for art? Do you want to involve all ages in that call?
- The group supported opening the call for art community-wide with the requirement that the art be related to the history of the area
- Support for including all ages to submit art
- Ideas for outreach include contacting adult artists and working with churches to get kids involved (John will talk to local church; Nicole is an artist and also volunteered to help with the effort)
- 3. How could we help promote this call to artists and what kind of participation would you expect?
- Share history locations on call for art (Betty will help with resources)
- Consider distributing flyers in neighborhoods for outreach (Kari will share with Girl Scouts group)
- Ask APP for copies of artwork submittals that we display at Neighborhood Night Out (NNO) for feedback and to garner interest

Other Construction Projects

Staff provided a description of other related construction projects the City is undertaking in the area including utility infrastructure improvements, street repaving and sidewalk repair. Staff will update the NAC during future meetings as projects progress and more information is available.

Outreach/Next Steps

- Consider using Nextdoor
- Flyers/walk around neighborhoods
- Mailings
- Food truck owner in Andersonville; Mac'N Cheese vendor (John will help contact)
- Share information on neighborhood projects, as well as pictures/colorful images of APP @ NNO event in August
- Share NAC email contacts with group for future collaboration among members
- NAC members to solicit feedback from other neighbors and share information on projects, including getting all voices involved
- Focus on positive aspects of neighborhood projects and benefits for neighborhoods
- Provide notes from meetings via email and or post on webpage

Next NAC meeting TBD – tentatively set for July

Action Items:

- 1. Send list of members and email addresses to the NAC (City)
- 2. Contact Art in Public Places (APP) about paver process (City)
- 3. Follow up on "parking lot" items (City)





Attachment 1

Lincoln Corridor Plan (LCP) – Neighborhood Project Implementation Neighborhood Advisory Committee (NAC) – Summary Table Last Updated: May 27, 2015

Project		Timing of	
ID	Description	Implementation	Status
А	Brewery Wayfinding Signs in Buckingham	Summer 2016	
В	Transfort Bus Stop Improvement at Vine/Alta Vista	Summer 2015	In design
С	Lemay Push-Button Pedestrian Signal at Streets	Fall 2015	In design
D	Lemay New Sidewalk at Walmart	Fall 2015	In design
E	Lemay Interim Sidewalk between Lincoln Avenue and Buckingham Street	Fall 2016	
F	Gateway/Interpretive Signage (Entry Monuments) in All Neighborhoods	Summer 2016	
G	Park Improvements at Streets	Summer 2016	
н	Signage Addressing Cut-Through Impacts in Buckingham	Winter 2015	Complete
1	1 st Street New Sidewalk between Lincoln Avenue and Buckingham Street	Fall 2015	In design
I	3 rd Street New Sidewalk between Lincoln Avenue and Buckingham Street	Fall 2015 or later	In design
J	Alley Improvements in Buckingham	Summer 2016	





Attachment 2

Lincoln Corridor Plan (LCP) – Neighborhood Project Implementation Neighborhood Advisory Committee (NAC) – Other Community Issues List May 27, 2015


NAC Member Ideas (beyond the scope of the LCP Neighborhood Projects):

- Future traffic signal at Lemay/Buckingham intersection
- Alternative off-street path for brewery patrons near Odell Brewery area
- Consider additional and or larger speed bumps with street resurfacing project in Buckingham located on 1st and 3rd Streets (existing bumps are too gentle to slow down traffic)
- Wayfinding ideas and education opportunities may include litter control, noise, alternative travel between breweries (incorporate in flyer or pamphlet distributed at breweries)
- Adopt a neighborhood/breweries sponsor cleanup program
- Murals consider locations such as restroom at Buckingham Park
- New sidewalks in Alta Vista (*Staff will provide more information on this*)
- Timing of future Lincoln sidewalk construction?
- Future sidewalks on E. Vine Drive
- Clean play area in Andersonville east of homes

Note:


The projects identified above are outside of the scope of work for implementing the ten neighborhood projects funded as part of the Lincoln Corridor Plan Implementation. These projects are not on an approved City work program, but may be implemented in future if included in a work program and funding becomes available.

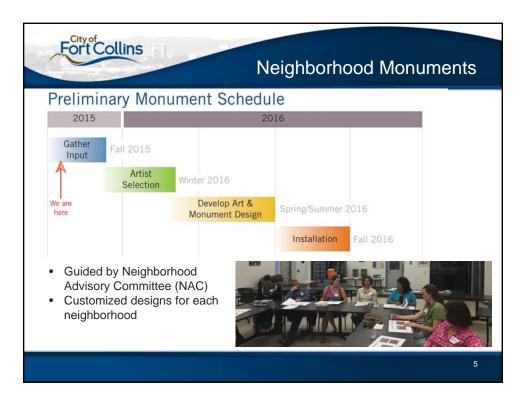
Appendix B. Northside Neighborhoods Historical Celebration Presentation (10/21/15)




FortCollins	Agenda
6:00 – 6:10	Welcome
6:10 – 6:15	Introduction
6:15 – 6:45	Presentation
6:45 – 7:00	Data Collection Project Kick-off
7:00 – 7:30	Open House/Reception
	2





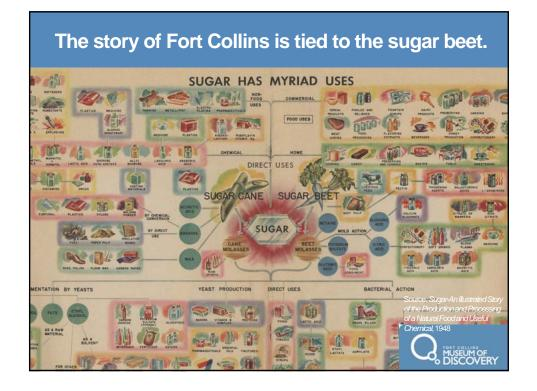


























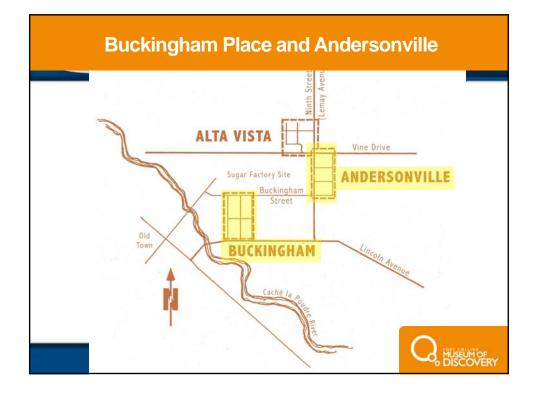

















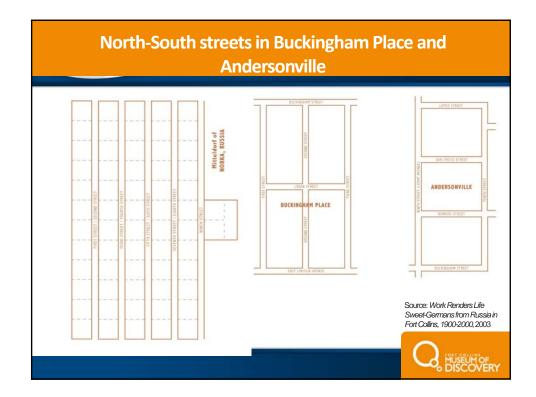

















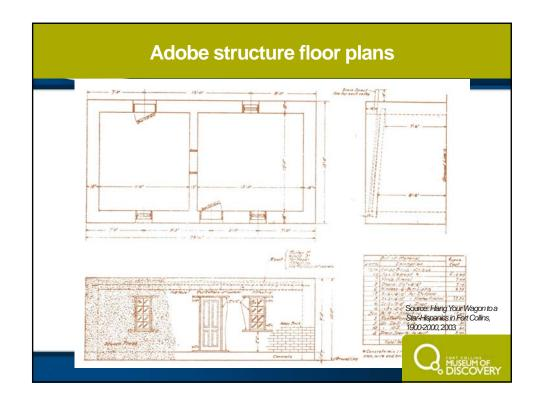





















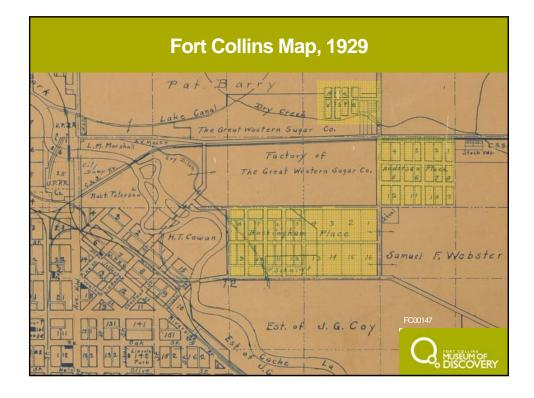


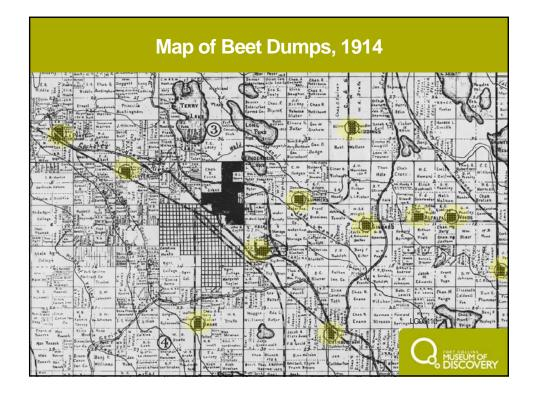








Joe Herrera Oral History, 1975 Dole maker is lik a Bay _ thigh BX - Ja Any Grund not too Sar it is better if Can get some Clay Ground paur water on and mixit like after the med Mixing Cement pretty wel mixed add So Strow an mix it again until the much gets kind a little Thick So when you fill Doby Maker and take The Dobey stays in MUSEUM OF DISCOVER







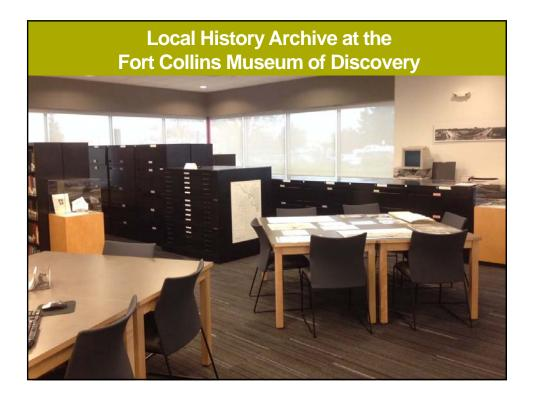


BUILDING DESCRIPTION AND VALUE	E CALCULATION	CARD OF CARDS
CLASSIFICATION NO. 1.2.1 MAIN BUILDING DESCRIPTION BLOG NO	GROUND PLAN SKETCH	AREA-MAIN BUILDING
TYPE AND USE ROOPING ATTIC	tero construction of the second	22 × 24 5.25 11
2. PANILY DWELLING DULY UP ASPIALT		* 77
SHINGLE ASSAULT FRIDERIN & DAFIN F.S.		*
ROW HOUSE ARATMENT BUILDING ARESTON BATE PORCHES	A DA IMA	
	E (5) (5) (11) -	
UNITS AND MOUNTS OF STREAMS	1 Para 1	4
Aug 1 5 BASENENT HEATING 17	26.60	
AREAL D THE D AND D STUYE	E	TOTAL
FOUNDATION ATS NOVE WARMAIN: PUPELED	E	REPRODUCTION CORT AND FINAL VALUE
PORTS ON PIERS	B (B) - There :	MAIN BUILDING
WALLS HOT WALLS KIND HOT WATER OR VAPOR	HU3 A	ITEM AREA OR SHIT TUTAL
EXTERIOR WALLS FINISHED ROOMS. STEAM	1 01	BASE
WOOD FRAME DATE FLOORE GAS STELN RADIATORS	-	1.2.11 522 347-1243
SHEATHING I ING. BUSPLOOR INT. D 2D UP AUR CONDITIONING	E (20)	ADDITIONS (PLUS)
BOLED MARDNEY NO BUEFLOOR 181 LI BE UP AUTOMATIC BURNER OF STORER		10 AU 20
SIDING: DI WOOD JOINTE THE ONL ON GAS COAL		40 16 26 4
BOARD AND BATTERS	turner and the second second	24
BRINGLES WOOD	FRONT	
ASPHALT ASSESTOR HARSWOOD SOFTWOOD MUNICIP PLETURES	DEPRECIATION AND OBSOLESCENCE	DEDUCTIONS (MINUS)
Brucco Manager 2011	A. Age (NORMAL DEPRECIATION) . 50-5	28 528 124 67
BRUNE VENER	B. PHYRICAL CONDITION%	58 578 .51 269
BRICE BOLDS PACE PACE PLANTERED OR EQUAL AUTOMATIC WATER HEATER	C. MODERWIZATION (SINUE)5 D. TOTAL DEPENDIATION5	9 511 124 127
CONCRETE BLOCK	E. NET CONDITION (100-D)5	128 505 1033 12
BD. PT. NATURAL PINEPLACES	SPECIAL OBSOLESCENCE	BASE REPRODUCTION 12/1.
TUPE ROOF	P. LOCATION LAREA NOI5	the second se
MEDIUM DI STEEP DI SOFTWOOD SHIR STATE OF REPAIRS	G. OTHER	FIRAL VALUE-
FRAMENES SIMPLE	J. FINAL NET CONDITION (100-H) XE5	Contraction of the second s
AVERAGE DIFFICULT ELEC GAS None PAIR O Pors		SUMMARY OF BUILDING VALUE
	MAJOR ALTERATIONS OF ADDITIONS	MAIN BUILDING \$ 610
130 32 Stimat Ciones		BARAGE 100
GARAGE AND MINOR BUILDINGS	The second se	MINOR BUILDINGE
CLARS DO. WIDTER DOTTY AREA WALLS FLOW BUDF THE WE HEATING LIGHT		CTIVER IMPROVEMENTS
26.60 1912 214 Wind Clim Marsh	190 32 79-21 49	
ABLE I. R. R. 28 2.3.9 Blied Others Shingle	250.32 60-80 100	TOTAL BUILDINGS
Production and the second s		DEPROVEMENTS \$ 7.10
SPECIAL BUILDING NOTER		




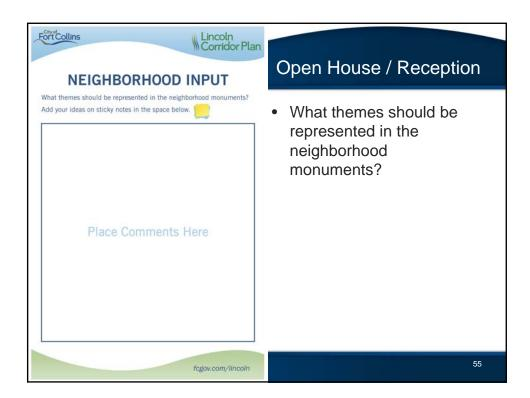


<section-header>











Appendix C. Monument Input

Input was collected through a variety of means, including post-its from attendees of the Northside Neighborhoods Historical Celebration Event (10/21/15) and a short survey. The distribution was as follows:

- At Oct 21 event (31 attendees)
- Online (15 completed surveys)
- Hardcopy (16 completed surveys, 6 of which were conducted in Spanish)
- Interviews (2)

Over 3/4 of respondents are current or past residents of the Northside Neighborhoods. The survey questions summarized here include:

- 1. If you had to describe this/these neighborhood(s) to a stranger, what would you say?
- 2. What's something surprising about this/these neighborhood(s)?
- 3. What do you see as the desired future of this/these neighborhood(s)?
- 4. What themes do you think should be reflected in the neighborhood monuments? Why?

The last section includes other input provided (e.g., other comments, photos, historical artifacts)

Northside Neighborhoods Historical Celebration Event (10/21/15)

At the end of the evening, attendees were asked to provide themes that should be represented in the neighborhood monuments. Each participant had three post-it notes to provide themes and could provide the same response multiple times.

Post-It Responses:

• (11) Sugar Beet Farming*	 Neighborhoods in their modern form are changing 	
• (4) German-Russian immigrants	Bike culture	
 (4) Hispanic – culture 	Dike cultureDutch	
• (3) Diversity –Diverse neighborhoods &	 Long-term residents (Romeros, Trujillo, Martinez) 	
multi-cultural community		
• (3) Floods –growth as a community,	 Second class citizens not having basic 	
brought people together & river impacts	needs met compared to others, even now. Haves and have nots	
• (a) Boon and Browney culture Hop'n Poots		
 (3) Beer and Brewery culture – Hop'n Beets & From Beets to Brews 	Immigrant families	
	• Multiple ethnic groups playing ap	
• (2) Agriculture – start to industry, fertile lands and growth, plants & people	 Multiple ethnic groups playing an important part of history and many 	
lands and growth, plants & people	experienced oppression but still thrived	
	and continued on	
• (2) Breweries & Beer workers	 Music 	
 Incorporate the history and the current 	 German weddings (Hochzeit) – church 	
	bells	
• Hops	Shroot Farm Go Beets!	
Neighborhood-specific:	Notable Slogans:	
(2) Buckingham	From Beets to Brews	
Hispanic culture	The Beet Burbs	
Recent family histories	Recent family histories • Hop'n Beets	
Andersonville – include recent family histories	 Hey sugar, lettuce turnip the beet! 	
(Gavaldon family, Anderson family etc.)		
Alta Vista – include recent family histories		

*3 post-its from the same person

Survey Responses by Neighborhood

Responses to each question are grouped by neighborhood. Responses that applied to all neighborhoods are listed under "All."

Q1: If you had to describe this neighborhood to a stranger, what would you say?

Buckingham

- Diverse, historically rich, developing neighborhood.
- Family friendly Diverse Walkable to Old Town and breweries Lot of character Close to park, trail, river
- Up and coming neighborhood in the River/Brewery District. Has been a bit rough around the edges but a lot of new home owners coming into the neighborhoods and fixing the houses/yards up.
- Eclectic, changing, historical, controversial, up and coming, high home/land values, unique, close to old town
- Friendly people, quiet
- These neighborhoods were predominately Hispanic, they are three of the oldest neighborhoods in Fort Collins. Once filled with great culture and History. Today they are being gentrified and we are losing the long time Hispanic community we once had. With that we are losing diversity in Fort Collins, how sad is that.
- Up and coming. Eclectic. Funky. Quiet but close to old town. Friendly neighborhood. Lot of history. Traditionally Hispanic but undergoing change. Dynamic
- Oldest neighborhood in Fort Collins. Small older homes in a neighborhood that is slowing getting cleaned up and updated.
- Friendly, care for neighbors
- Buckingham is a nice quiet neighborhood nice place to live. Andersonville is a nice neighborhood to raise a family.
- There's breweries and it's an up and coming area
- Friendly family neighborhoods
- I would say that this neighborhood used to be made of more Latino residents, but now the majority is Americans.
- It is very calm and safe
- Called "the Jungles", small houses, Dirt roads

- Tough sometimes to live there and work in the beets, Spoke German at home, Had to make their own fun, no parks in the neighborhood
- Historic, diverse, eclectic, family neighborhood, strong connections between neighbors, "neighborhood', strong sense of community & belonging

Andersonville/San Cristo/Via Lopez

- Awesome
- These neighborhoods have changed greatly and now consist of diverse communities. My neighborhood has a mixture of historic buildings, newer homes all built similarly and also with the addition of mobile homes.
- Friendly, care for neighbors
- Buckingham is a nice quiet neighborhood nice place to live. Andersonville is a nice neighborhood to raise a family.
- Friendly family neighborhoods
- That it is a calm/tranquil neighborhood but a bit dirty because there is a lot of disorder/mess outside of houses.
- It is a calm/tranquil neighborhood.
- It is a calm and pretty neighborhood with access to other locations.
- Calm

Alta Vista

• Smaller, quiet, family centered, connected, somewhat removed/unique from the rest of Fort Collins (esp. CSU), historic

All

• They are right in the heart of where the action is occurring for redevelopment in the city. They are relatively small neighborhoods, compared to suburban developments, and consist predominately of small, early to mid 1900's simple wood houses that were built to house the workers of the old Great Western sugar factory. Many people have families that have lived there for two or three generations, and have Hispanic and

German roots. Others are newcomers to the neighborhoods, looking for affordable housing close to downtown. They have great trees and two of the three have great access to their local neighborhood park.

- They have so much history to preserve. The city and developers are trying to destroy them by neglect and ignoring the views of others. There is documented proof of this behavior.
- These are neighborhoods that were built as German, Russian European worker neighborhoods. As time moved on and street names changed, people from around the world have lived in what has become an International Neighborhood.
- Family oriented, cultural history/identity
- These are the neighborhoods of the sweat labor that built Fort Collins.
- Historic neighborhoods, originally built for migrant workers around the turn of the century. Close to Old Town, without the price. Buckingham is in the Brewery District.
- Part of Fort Collins that is rich with immigrant history.
- Our Grandfather Amado Gavaldon a sugar beet farmer recognized in 1945 as top 10 farmers for the area. We have our grandfather's home at 612 Ninth St. I have photos.
- Historical, Sugar Beets, Immigrants, Suppressed, Immigrant Growth, Victim mentality

Q2: What's something surprising about this neighborhood?

Buckingham

- The diversity that currently calls these areas home.
- It always seems like everyone gets along-until you go to a community meeting. :/ The history was awesome to learn about!!
- Amount of continued gang related/pety crimes.
- History seems more rooted in Germans from Russia but that goes unnoticed or not talked about with present day concerns. Despite the positive attention and acknowledgment this neighborhood gets from the city and the public, some people are still very negative. The increasing desire for people to live in our neighborhoods is skyrocketing home values.

- I can't think of anything surprising.
- That the city would allow folks to come in and scrap house and build monster houses in this once wonderful neighborhood. Also most surprising to me is the attitudes of people moving in that have money. they have made it clear they don't want us here.
- That is hasn't been "discovered" sooner!
- The community feel
- Andersonville has a museum located in the neighborhood. All three neighborhoods are surrounded by breweries.
- The amount of properties being remodeled
- The history
- There are breweries around therefore there are a lot of drunk people walking through the neighborhood.
- The activity that happens, there is a lot of coexistence/familiarity in the neighborhood.
- Just how people worked there, Sugar beet industry was so intense - so many steps to plant and harvest the beets... planting in April, thinning in May, weeding constantly, harvesting in October. Stan went into great detail about each step of the beet process, Fun times like Dutch Hops, dances just for fun or to celebrate weddings, playing marbles as a kid
- Sugar beet industry was a big part of life, Stench from the sugar beet processing plant, Flooding in the neighborhood from the nearby river many times
- Long-term family residents

Andersonville/San Cristo/Via Lopez

- It has filled in with many new families. The town-city of Fort Collins looks down at this area as low grade people and plan to build units that will pressure our life style & safety
- The history that is contained here that is hardly know to much of the city!
- Andersonville has a museum located in the neighborhood. All three neighborhoods are surrounded by breweries.
- The history
- I feel that there is discrimination because it seems that they only give fines, for not cutting the yard/field of wild grass, to some people for example to myself (I am a Latina).
- The neighbors are very friendly.

• Living together, comunication, privacy

Alta Vista

• (No responses specific to this neighborhood)

All

- The history of the people there. We have living history of people there today and those who have family. We can share stories that the city and others don't know. We can even correct history that at the city and CSU.
- I was surprised to learn of the names of the neighborhood and streets were changed as the ethnicity changed. I don't think we would do that today, at least I hope not.
- Interconnectedness among residents now and historically
- That they still exist. There are no other neighborhoods in ag and commercial areas.
- Quirky homes tucked away in these neighborhoods.
- The number of people that have lived there over the years and the number of houses built by their own owners.

Q3: What do you see as the desired future of this neighborhood?

Buckingham

- To maintain the history of the neighbors while welcoming and inviting the changes Fort Collins is experiencing.
- Brewery-friendly Desirable for young professionals & families
- Continued younger professionals/family will move into the neighborhoods and continued to clean them up. With all of the breweries in the areas these are going to become very highly sought after places to live.
- Peace between past and present. Watchful eye on the surrounding areas impacts on our quality of living (traffic, etc.), safer park in Buckingham.
- That everyone would get along and let each family live in a manner that works for them while also respecting their neighbors

different ways of living. That if someone had a conflict they'd be able to discuss it rationally with their neighbors and work out a resolution. That kids can play in the streets. That it's safe to walk around at any time of day/night.

- That all people could live in harmony. I have lived in this neighborhood when white people started to move in. They came to this neighborhood because it was affordable and we had no problems. It is unfortunate to see where this neighborhood is today. Over half of the Hispanics have left, and we were here long before any of these folks even knew about our neighborhood. We have learned that money seems to have great power here, and if you don't have it then you should leave. It has left me feeling very sad and disappointed.
- Now that the streets and sidewalks look good, it's time for some of the neighbors to get their homes and yards looking good.
- Continue to be cleaned up and taken care of.
- A way to leave Andersonville during th? And high traffic times. A light on Sangre De Cristo
- Not sure would like to see relief w/heavy traffic though
- Family dwellings throughout
- Growth
- Construction of houses or apartments instead of large businesses.
- That they build more xxx(can't read the word) in the neighborhood because it already doesn't look to be habitable.
- Like that there are improvements in the neighborhoods, but doesn't want to take away from the people who originally settled down there.
- History of sugar beets, just how influential that was in their lives
- Opportunity to share history with people walking in & visiting neighborhoods. Buckingham has many out of towners walking through on brewery tour. I like the idea of "historic-story' plaques

Andersonville/San Cristo/Via Lopez

- Sad, if they build more apartments
- More awareness to be brought to the history of these neighborhoods and the Hispano and Mexican American sugar beet farmers & their styles.
- A way to leave Andersonville during th? and high traffic times. A light on Sangre De Cristo

- Not sure would like to see relief w/heavy traffic though
- Growth
- It would have a large park and traffic lights so we could leave from here, because of traffic, sometimes we have to wait up to 10 minutes in order to cross the street.
- It would be good if it had stoplights on Lemay Street at the exit from Andersonville.
- A park
- Development

Alta Vista

• No surrounding/intrusive developing, outside developers, etc. Maintaining a safe, connected community

AII

- Strong bonds between neighbors, and a good relationship with adjacent business and industry. I think that the demand to knock down some existing houses and build larger homes will increase very quickly, which would certainly change the character of the neighborhoods and not be a good change in my opinion.
- Preserving the neighborhoods as is today so current residents will not be pushed out as they are today.
- These are Historic Urban areas, and should be left to flourish with the city of Fort Collins.
- To feel safer (some negative history of drug houses, I had some things stolen from my yard), feel connected to the larger community (San Cristo felt like an island in a sea of traffic), clean, a bit hip but not to the degree that it loses its identity, just a little more rejuvenated
- Retain the history while providing modern interconnectivity and basic services they're just now receiving.
- New owner/occupants purchasing and updating/rejuvenating the homes.
- Preserve the historic quality -- avoid new development.
- Maintaining a sense of place/history as a stepping stone into the future

Q4: What themes do you think should be reflected in the neighborhood monuments? Why?

Buckingham

- Sugar beets, farming, brewing, community. All of those areas incorporate the different time lines of the neighborhoods.
- Both the historical sugar beet industry AND the current brewery industry. Hops & Beets because we need to remember the history and embrace the future.
- Bikes, Breweries, natural resources (Poudre River), sugar beet culture I think it is good to look at the past uses of the area but more importantly what the future holds.
- History (ALL who worked with sugar beets) melded with a
 positive forward moving outlook of what we are becoming. Our
 history is unique and very important to residents who've grown
 up here and it's also changing. I feel like my family moving in to
 this neighborhood 7 years ago and setting down roots is
 unwelcomed by a few (not all) and the few being very outspoken.
 The current story of our neighborhoods is going unacknowledged
 yet needs to be.
- I don't think we need monuments. Seems excessive. The money could be used for other things to benefit the neighborhoods.
- Because Hispanics and Mexicans have been overlooked for way to long in this community, I think it would be appropriate to acknowledge the Hispanic/Mexican beet workers. They never got the recognition they deserved, they helped Fort Collins flourish. Yet as history has been told they were considered "cheap labor" and they were not considered smart or wanting to advance. How degrading is that, and this is our history, perhaps we can change that to show the hard work these folks did and honor people that were degraded and continue to be degraded through the history.
- I don't like the idea of monument. I favor plaques describing history of neighborhood, perhaps 3 or 4 in Buckingham. Since this would be much cheaper than a monument I think there could be several different one. Many people walk through Buckingham. This would be history lesson.
- It should reflect the full history including the German-Russians that first settled the neighborhood due to the beet farming

industry. Because if the whole history is not reflected it's misleading.

- I believe that the monuments are a waste of money These neighborhoods have other issues that should come first before placing a monument
- Hispanic heritage—Many Hispanics live in all 3 neighborhoods.
- Things referring to old town and the breweries They epitomize Fort Collins
- I'm not sure
- Something backlit with the name of the neighborhood It would be pretty.
- They should reflect the xxx (can't read word) Hispanic. Because in this neighborhood where we live the majority is Latinos.
- "How Sweet It Is"- sugar beet industry in Fort Collins, or "The Sweet Smell of Success", "Unser Leit" - "Our People", Something on the German from Russian families who lived there for a long time, commemorate the families like Kling, Specht, Waag, Deines, and more.
- Beets, German-Prussians, Hispanic

Andersonville/San Cristo/Via Lopez

- Themes that show the struggles there members of our community faced and the types of life styles they experienced, the homes they live in, how they were treated in the town etc. Because history is important! Problems that these people still face can be greatly understood by learning about their histories.
- I believe that the monuments are a waste of money These neighborhoods have other issues that should come first before placing a monument
- Hispanic heritage—Many Hispanics live in all 3 neighborhoods.
- I'm not sure
- Something referring to peace because, it seems like a good theme to me.
- Something noteworthy/flashy with the name of the neighborhood because many people don't know the name of this neighborhood.
- Strength Because they're aren't problems here
- History, tradition At least 50% of the residents are Latinos.

Alta Vista

• History. Hard for me to say as I've only been here 1.5 years.

All

- Roots and wings. Sugar Beet factory / industrial roots, and strong family roots- gave the people wings to aspire and grow. Strong neighborhood bonds and multi-cultural acceptance. As explained above.
- History of the sugar beet farmers, residents that have lived and living today. I would like my family, Gavaldon Family recognized for our contributions, like street naming of Andersonville and my Grandfather being recognized as one of top 10 sugar beet farmers in 1945. The city has the photo that I sent. We have lived there and made contributions to the area and city. The photo and and street naming comments are on file with the city. Please ask Darin A and some of his staff for the photos
- Monuments should show the cavalry background from Camp Collins. Because the roots of these town are from the French Trappers on the nearby Cash La Poudre River and U.S. Cavalry.
- Perhaps the history of sugar beet workers and cultural backgrounds that founded and resided there (German to Mexican American?) Perhaps prominent local family names from the neighborhood maybe even replacing the numbered streets? Get stories from local families that have been there for years. I also lived on Wood Street and it was surprising how connected that neighborhood was to San Cristo, with family connections. I was able to learn a few stories of day to day life, like how one woman would keep a pot of beans on the stove all day and all the neighbors would drop by to share a bite to eat. You don;t have that nowadays and I wish I could have experienced that. It's a life that I think was meaningful, with strong connections, even if scarce in resources in some ways.
- Diversity of the immigrant populations that have cycled through the neighborhoods. Latino influence of the current neighborhoods on modern Fort Collins because these neighborhoods represent a history of how Fort Collins has developed particular with regards to minority populations. This is a VERY white town with pockets of brown, historically pushed away to the margins.

- Why do they need monuments? If the neighborhoods want monuments, they should put them up themselves, like other Homeowner Associations do. Should not have city money going towards this.
- History of sugar beet industry in Fort Collins, history of other reasons people moved to these communities (employment opportunities, etc.).
- Immigrants' origins

Other Input

- Some books that may be of interest to your cause that I have been reading in my Mexican Studies class at UNC "White Gold" Donato "Experiences of Hispanos & Mexicans in Colorado"
- \$90k is too little for 6 monuments in three communities
- Gavaldon family history in Fort Collins dates back to 1911. Members of the family were very involved in the sugar beet industry. Amado Gavaldon was one of the Great Western Sugar High Ten beet growers in 1945.



Left to right, back row: B.F. Shader, Amado Gavaldon, Harold Long, Charles Rigden, Godfred Becker, Ed Vance, Sam Rein, J.W. Brunz. Left to right, front row: Albert Larson, Jake Mill, Gordon C. Dyekman, B.T. Brown.

• In 1975, Edward Gavaldon (brother of Jerry Gavaldon) was instrumental in getting the street names in Andersonville to reflect prominent citizens/topics from the neighborhood. He presented his naming suggestions to city council and was successful in his effort to get the street names changed from A Street to Romero Street, B Street to San Cristo, and C Street to Trujillo Street. A copy of resolution 75-7 from February 4, 1975 is below:

RESOLUTION 75-7 OF THE COUNCIL OF THE CITY OF FORT COLLINS CHANGING THE NAMES OF CERTAIN STREETS IN ANDERSON PLACE, A SUBDIVISION IN THE CITY OF FORT COLLINS
BE IT RESOLVED BY THE COUNCIL OF THE CITY OF FORT COLLINS:
That the name of that certain street heretofore known as A Street located in Anderson Place, a subdivision in the City of Fort Collins, is hereby changed to Romero Street; and
That the name of that certain street heretofore known as B Street located in Anderson Place, a subdivision in the City of Fort Collins, is hereby changed to San Cristo Street; and
That the name of that certain street heretofore known as C Street located in Anderson Place, a subdivision in the City of Fort Collins, is hereby changed to Trujillo Street.
Passed and adopted at a regular meeting of the City Council held this 4th day of February, A.D. 1975.
ATTEST: Mayor C.
ATTEST: Mayor C.
City Clerk

• The Gavaldon family owns the home at 612 Ninth Street. The family has been an active part of Andersonville since the 1930s-1940s. The family's history in Fort Collins is rich and extensive and Jerry Gavaldon would like this to be made clear in the monuments.

(This page intentionally left blank)

Appendix D. NAC Member Project Idea Table

Idea #	Description	Notes
1	Future traffic signal at Lemay/Buckingham intersection	 Not currently warranted based on existing traffic Arterial intersection will move with Lemay realignment and may have a traffic signal if warranted by the level of traffic
2	Alternative off-street path for brewery patrons near Odell Brewery area	 Initial coordination between owner and City of Fort Collins Pursued but did not receive funding New 3rd Street sidewalk provides viable alternative
3	Consider additional and or larger speed bumps with street resurfacing project in Buckingham located on 1 st and 3 rd Streets (existing bumps are too gentle to slow down traffic)	 Traffic Operations reviewed this request and confirmed that the existing specifications meet the design criteria for local residential streets
4	Wayfinding ideas and education opportunities may include litter control, noise, alternative travel between breweries	 The City will explore incorporating these ideas into materials (e.g., flyer, map, pamphlet) distributed at breweries (Neighborhood Project A)
5	Adopt a neighborhood/breweries sponsor cleanup program	 The City could help facilitate a neighborhood/business clean-up program (e.g., "Adopt a Street") as part of the wayfinding effort (Neighborhood Project A)
6	Murals – consider locations such as restroom at Buckingham Park	 City Staff will explore potential future coordination with Art in Public Places (APP) Program
7	New sidewalks in Alta Vista	 Installation of sidewalks would also require substantial drainage- related improvements Potential grade and right-of-way challenges to address

Idea #	Description	Notes	
8	Timing of future Lincoln sidewalk construction?	 Lincoln Avenue sidewalks from Lemay to Willow will be constructed in 2016 The sidewalk on the segment between Willow and Jefferson/Riverside is not currently funded as a capital project; segments could be funded in the interim by redevelopment 	
9	Future sidewalks on E. Vine Drive	 The north side sidewalk will likely be tied to redevelopment City Staff will explore feasibility of a capital project to fund portions of missing sidewalk that development may not be responsible for 	
10	Clean (maintain) play area in Andersonville east of homes	 Future coordination with HOA to better maintain and keep clean the detention area 	

Note: These ideas were brought up at the first NAC meeting (5/27/15)