# **COLORADO CULTURAL RESOURCES INVENTORY**

Historical and Architectural Reconnaissance	Official eligibility determination (OAHP use only)
IDENTIFICATION   1. Property Name: UNKNOWN Itistoric Current Other   2. Resource Classification: X Building Structure Object Sites/Landscape   3. Ownership: IFederal State Iocal non-profit X private   Induction Induction Induction Induction X private	DateInitials Determined Eligible- NR Determined Eligible- SR Needs Data Eligible District - Contributing
LOCATION	
4. Street Address: 121 N WHITCOMB ST	
5. Municipality: FORT COLLINS	licinity
6. County: LARIMER	
9. Parcel #: 9711305016 Lot: LOT 16 Block: 271 Addition: LOOMIS	
12. Location Coordinates:	
Lat/Long: Latitude40.587973296800001 Longitude-105.08661625800001	X WGS84

## DESCRIPTION

13. Construction features (forms, materials):

Stories	Style/Type	Foundation	Walls
1	Late Victorian	Concrete	Synthetic; horizontal siding
Windows	Roof	Chimney	Porch
1-over-1 double hung	Gabled; Composition Roof	North slope; metal	Partial-width projecting
			porch with shed roof; turned
			wood posts; knee walls with
			wood paneling

*Optional:* additional description (plan/footprint, dimensions, character-defining and decorative elements of exterior and interior; alterations, additions, etc.): Paneled wood door with three lights.

14. Landscape (important features of the immediate environment):

□ Garden X Mature Plantings □ Designed Landscape □ Walls □ Parking Lot X Driveway X Sidewalk □ Fence □ Seating □ Other:

14a. # of Ancillary buildings \_1\_ (Form 1417b attached for each ancillary building)

#### OAHP Form #1417 SHF 2016-M1-031, Survey of Loomis Addition

### HISTORICAL ASSOCIATIONS (based on visual observations and/or review of secondary sources):

15. Historic Function/Use: SINGLE DWELLING

Current function/Use (if different):

- 17. Other Significant Dates, if any:

18. Associated Areas of Significance:

□Agriculture X Architecture □Archaeology □Art □Commerce □Communications X Community Planning & Development □Conservation □Economics □Education □Engineering □Entertainment/Recreation □Ethnic Heritage □Exploration/Settlement □Health/Medicine □Industry □Invention □Landscape Architecture □Law □Literature □Maritime History □Military □Performing Arts □Philosophy □Politics/Gov't □Religion □Science □Social History □Transportation □Other

- 19. Associated Historic Context(s), if known: LOOMIS ADDITION HISTORIC CONTEXT (2015)
- 20. Retains Integrity of: X Location X Setting Daterials Design Workmanship X Association Feeling
- 21. Notes on integrity: Original horizontal wood siding was replaced sometime between 1948 and 1968. Siding has been replaced again since then to a synthetic horizontal siding. 1948 tax assessor's photo shows porch was enclosed. Porch roof had a pediment above entry that has been removed. Brick chimney once stood at ridge of roof. For these reasons, the property does not retain integrity of materials, design, workmanship or feeling.

22. Sources: Loomis Addition Historic Context (2015); Fort Collins History Connection Website, <u>http://history.poudrelibraries.org/</u>; Larimer County Assessor Records

### FIELD ELIGIBILITY RECOMMENDATION:

Note: eligibility recommendation based solely on architectural reconnaissance except as noted above. Full evaluations of historical significance require additional property-specific research beyond the scope of this form and typically require completion of the OAHP Historical / Architectural Properties: Intensive Level / Evaluation form (OAHP form # 1403).

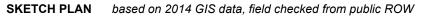
- D Potentially Eligible National Register
- D Potentially Eligible –State Register
- Detentially Contributing National Register District
- Detentially Individually Eligible Fort Collins Landmark
- X Potentially Contributing Fort Collins Landmark District
- □ Fort Collins Landmark
- \_\_\_\_ Needs Data

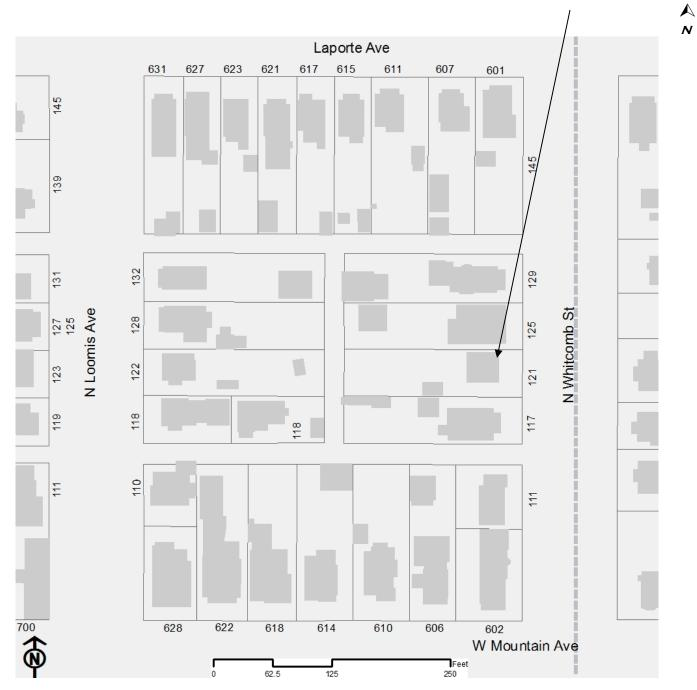
#### **RECORDING INFORMATION**

Survey Date: June 14, 2016

- Surveyed By: Luke Anderson
- Project Sponsor: City of Fort Collins/Historic Preservation Division
- Photograph Log: nwhit121.01.la, nwhit121.02.la

# OAHP Form #1417 SHF 2016-M1-031, Survey of Loomis Addition





## OAHP Form #1417 SHF 2016-M1-031, Survey of Loomis Addition

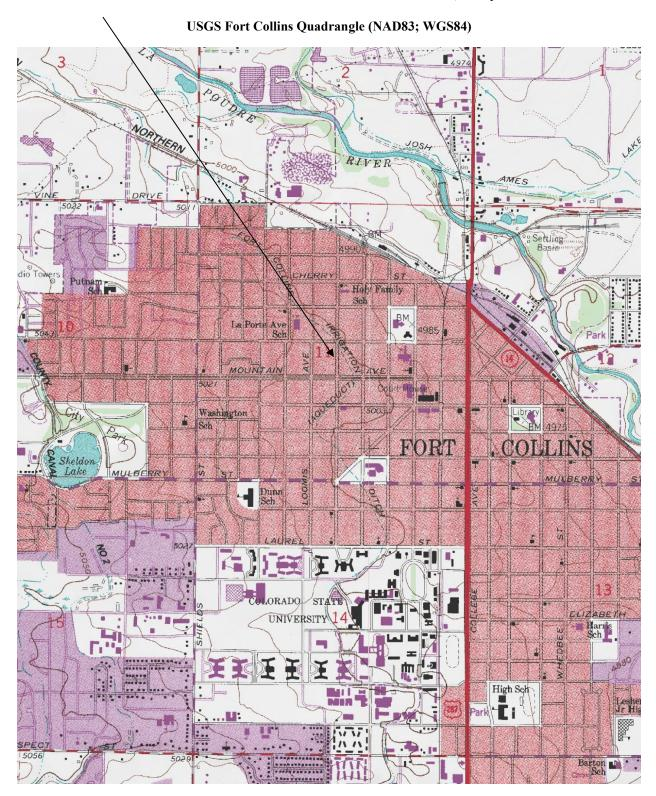
# PHOTOGRAPHS



121 N Whitcomb St., south side and east façade (Luke Anderson, June 2016)



121 N Whitcomb St., east façade and north side (Luke Anderson, June 2016)



None

# COLORADO CULTURAL RESOURCES INVENTORY

# Historical and Architectural Reconnaissance: Ancillary

## **IDENTIFICATION**

1. Property Name: 121 N Whitcomb St. □ Historic □ Current □ Other

2. Resource Classification: X Building □Structure □Object □Sites/Landscape

Gabled roof; composition

3. Ancillary Identification: Garage

## DESCRIPTION

Stories 1

Windows Not visible

4. Construction

<b>I</b> n Features (forn	ns materials):		
	Style/Type	Foundation	Walls
	Garage	Concrete	Wood; plywood siding
	Roof	Chimney	Porch

roof Optional: additional description (plan/footprint, dimensions, character-defining and decorative elements of exterior and interior; alterations, additions, etc.): Single bay garage; hinged garage doors.

None

HISTORICAL ASSOCIATIONS (based on visual observations and/or review of secondary sources):

- 5. Historic Function/Use: Garage
- 6. Date of Construction: 1930

Current Function/Use (if different):

- 7. Other Significant Dates, if any:
- 8. Associated NR Areas of Significance:

□Agriculture X Architecture □Archaeology □Art □Commerce □Communications □Community Planning & Dev't Conservation Economics Education Engineering Entertainment/Recreation Ethnic Heritage Exploration/Settlement DHealth/Medicine Industry Invention Landscape Architecture Law DLiterature Maritime History Military Performing Arts Philosophy Politics/Gov't Religion Science Social History □Transportation □Other

9. Associated Historic Context(s), if known: LOOMIS ADDITION HISTORIC CONTEXT

10. Retains integrity of: X Location X Setting □ Materials □ Design □ Workmanship X Association □ Feeling

11. Notes on integrity: Siding is likely not original.

12. Sources: Loomis Addition Historic Context (2015); Fort Collins History Connection Website, http://history.poudrelibraries.org/

Official	eligibility	determination
OAHP	use onlv)	

Date _	Initials	
	Determined Eligible- NR Determined Eligible- SR	
	Noode Data	

Eligible District - Contributing

### FIELD ELIGIBILITY RECOMMENDATION:

Note: eligibility recommendation based solely on architectural reconnaissance except as noted above. Ancillary buildings are not eligible on their own, unless specifically noted.

- Detentially Eligible NR
- D Potentially Eligible –SR
- D Potentially Contributing NR district
- Detentially Individually Eligible Fort Collins Landmark
- Detentially Contributing Fort Collins Landmark District
- □ Fort Collins Landmark
- Needs Data

#### **RECORDING INFORMATION**

Survey Date: June 14, 2016

Surveyed By: Luke Anderson

Project Sponsor: City of Fort Collins/Historic Preservation Division

Photograph Log: nwhit121A.01.la

# PHOTOGRAPHS



121 N Whitcomb St, Garage, east side (Luke Anderson, June 2016)