Conceptual Review Agenda

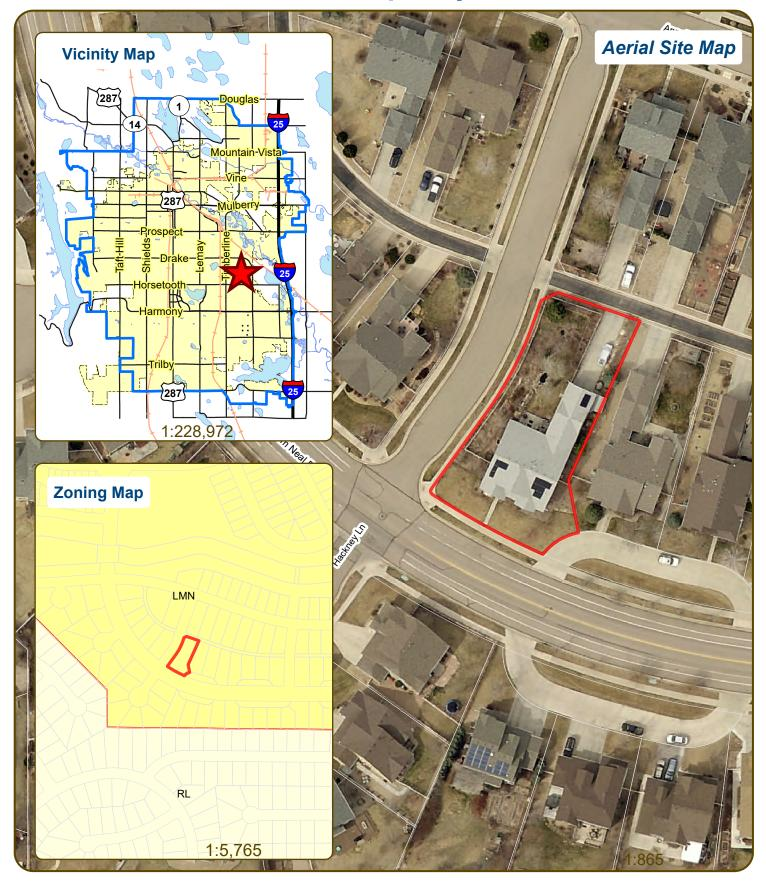
Schedule for 05/12/22

Meetings hosted via Zoom Web Conferencing

Thursday, May 12, 2022

Time	Project Name	Applicant Info	Project Description	
9:15	2702 William Neal Parkway Extra Occupancy Rental CDR220037	Mary LaDouceur 720-525-0691 Iadouceurmk@gmail.com	This is a request for Extra Occupancy Rental at 2702 William Neal Pkwy. (Parcel #8729160388). The applicant is requesting extra occupancy rental with 4 or more bedrooms and to provide parking via the alley accessed garage and driveway. The site is located at the NE corner of William Neal Pkwy and Hackney Ln. and is 0.41 miles west of Ziegler Rd and 0.43 miles south of Drake Rd. The property is within the Low Density Mixed-Use Neighborhood District (L-M-N) zone district and is subject to Administrative (Type 1) Review.	Planner: Will Lindsey Engineer: Tim Dinger DRC: Tenae Beane

2702 William Neal Pkwy Extra occupancy Rental



These map products and all underlying data are developed for use by the City of Fort Collins for its internal purposes only, and were not designed or intended for general use by members of the public. The City makes no representation or warranty as to its accuracy, limeliness, or completeness, and in particular, its accuracy in labeling or displaying dimensions, contours, property boundaries, or placement of location of any map features thereon. THE CITY OF FORT COLLINS MAKES NO WARRANTY OF MERCHANTABILITY OR WARRANTY FOR FITNESS OF USE FOR PARTICULAR PURPOSE, EXPRESSED OR IMPLIED, WITH RESPECT TO THESE MAP PRODUCTS OR THE UNDERL'ING DATA. Any users of these map products, map applications, or data, accepts same AS IS, WITH ALL FAULTS, and assumes all responsibility of the use thereof, and further covenants and agrees to hold the City harmless from and against all damage, loss, or liability arising from any use of this map product, in consideration of the City sharing made this information available. Independent verification of all data contained herein should be obtained by any users of underlying data. The City disclaims, and shall not be held liable for any and all damage, loss, or liability, whether direct, indirect, or consequential, which arises or may arise from these map products or the use thereof by any person or entity.







CONCEPTUAL REVIEW:

APPLICATION

General Information

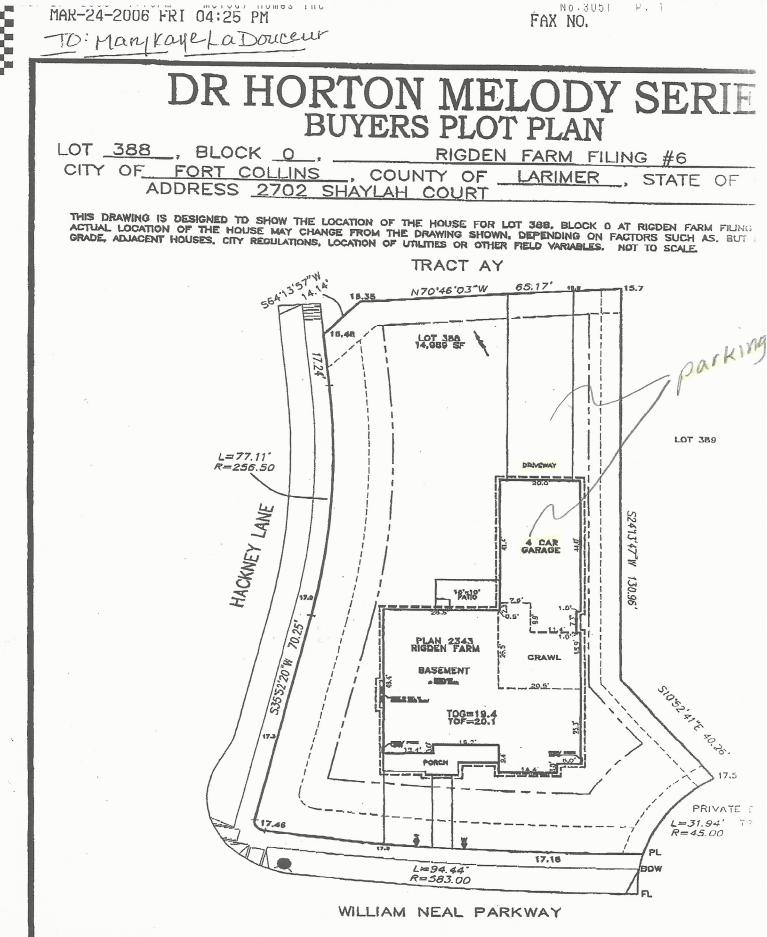
All proposed development projects begin with Conceptual Review. Anyone with a development idea can schedule a Conceptual Review meeting to get feedback on prospective development ideas. At this stage, the development idea does not need to be finalized or professionally presented. However, a sketch plan and this application must be submitted to City Staff prior to the Conceptual Review meeting. The more information you are able to provide, the better feedback you are likely to get from the meeting. Please be aware that any information submitted may be considered a public record, available for review by anyone who requests it, including the media. The applicant acknowledges that they are acting with the owner's consent.

Conceptual Reviews are scheduled on three Thursday mornings per month on a "first come, first served" basis and are a free service. One 45 meeting is allocated per applicant and only three conceptual reviews are done each Thursday morning. A completed application must be submitted to reserve a Conceptual Review time slot. <u>Complete applications and sketch</u> <u>plans</u> must be submitted to City Staff on Thursday, no later than end of day, two weeks prior to the meeting date. Application materials must be e-mailed to <u>currentplanning@fcgov.com</u>. If you do not have access to e-mail, other accommodations can be made upon request.

At Conceptual Review, you will meet with Staff from a number of City departments, such as Community Development and Neighborhood Services (Zoning, Current Planning, and Development Review Engineering), Light and Power, Stormwater, Water/Waste Water, Advance Planning (Long Range Planning and Transportation Planning) and Poudre Fire Authority. Comments are offered by staff to assist you in preparing the detailed components of the project application. There is no approval or denial of development proposals associated with Conceptual Review. At the meeting you will be presented with a letter from staff, summarizing comments on your proposal.

Business Name (if applicable)		
Your Mailing Address		
Site Address or Description (parcel #	if no address)	
	onal sheets if necessary)	
Proposed Use		
Total Building Square Footage	S.F. Number of Stories	Lot Dimensions
Age of any Existing Structures		
Info available on Larimer County's Webs If any structures are 50+ years old, good		<u>sessor/query/search.cfm</u> f the structure are required for conceptual.
Is your property in a Flood Plain?	∃Yes □No If yes, then at wha	t risk is it?
Info available on FC Maps: http://gisweb	o.fcgov.com/redirect/default.aspx?la	ayerTheme=Floodplains.
Increase in Impervious Area (Approximate amount of additional build	ling, pavement, or etc. that will cove	S.F. S.F. bare ground to be added to the site)
	unding land uses, proposed use(s), eas, water treatment/detention, dra	existing and proposed improvements inage), existing natural features (water bodies,

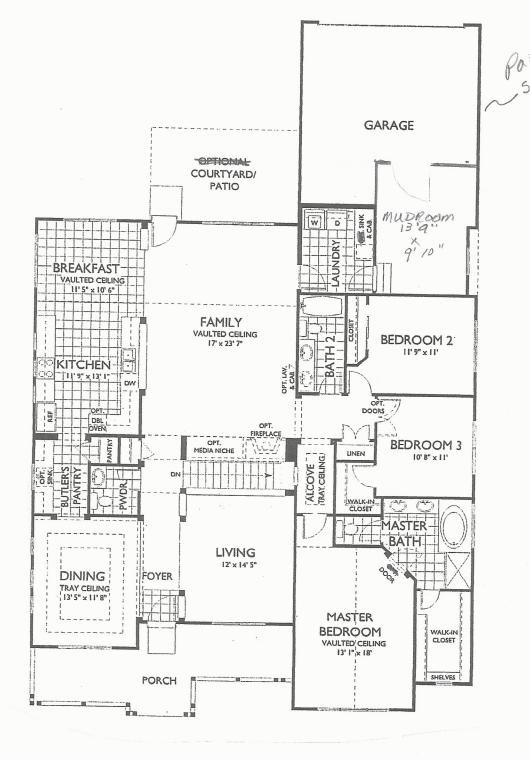
wetlands, large trees, wildlife, canals, irrigation ditches), utility line locations (if known), photographs (helpful but not required). Things to consider when making a proposal: How does the site drain now? Will it change? If so, what will change?



City, County, and / or other recorded regulations take precedence over the descriptions contained herein.

I/We the Purchaser(s) have reviewed the above and understand the type and placement of the house on the Property.

Existing improvements Property Location &

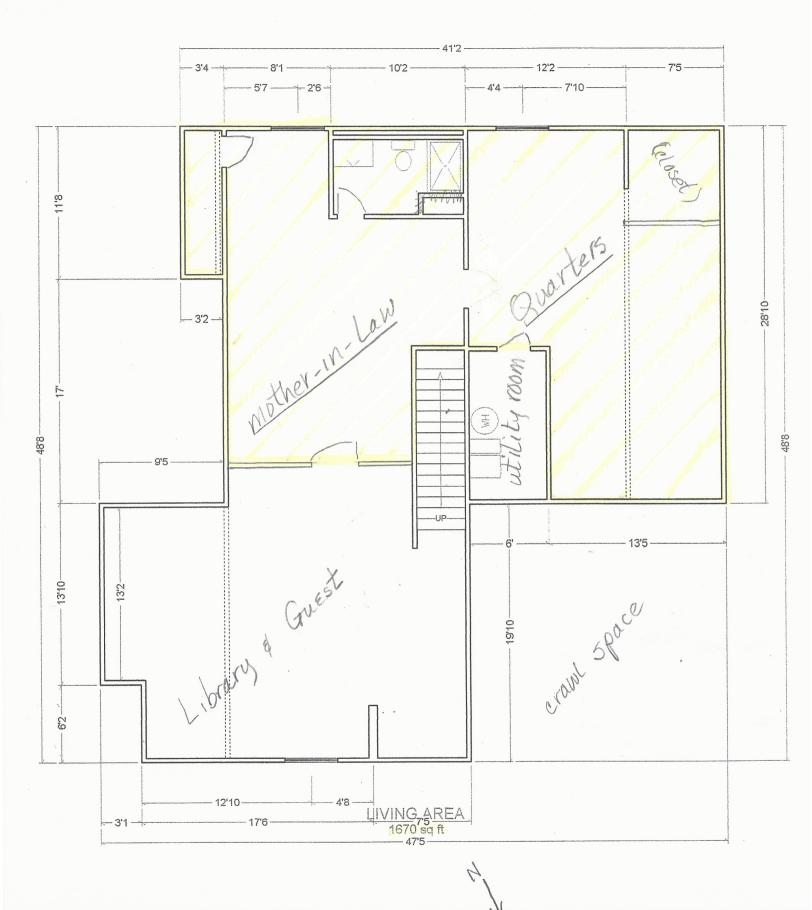


id sari

0

truch

Main Floor



Basement