## **Conceptual Review Agenda**

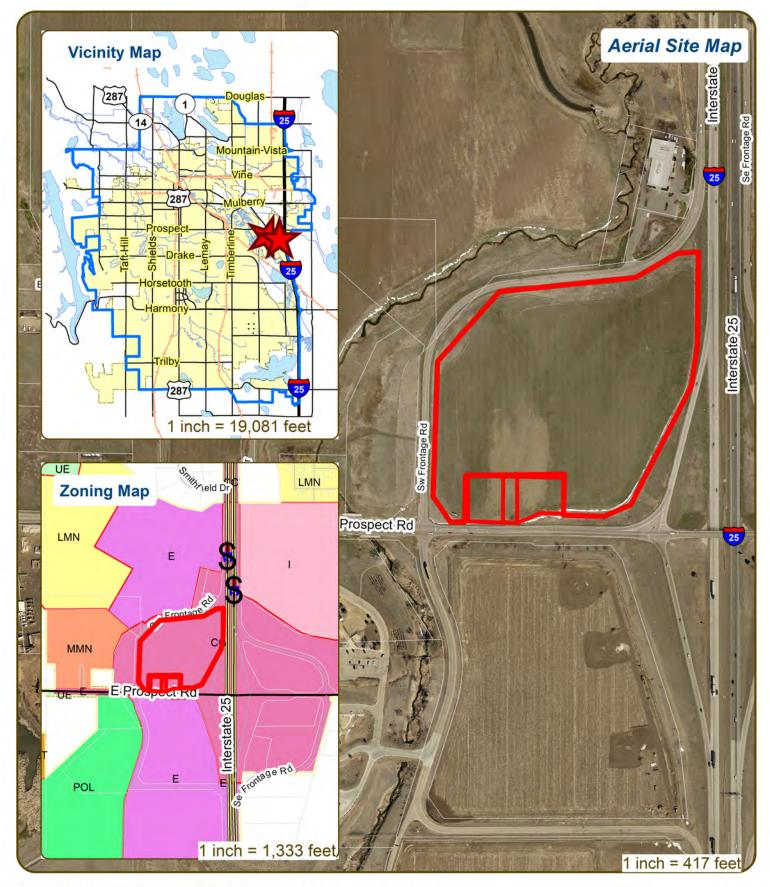
#### Schedule for 12/16/21

Meetings hosted via Zoom Web Conferencing

## Thursday, December 16, 2021

Time	Project Name	Applicant Info	Project Description	
10:15	NWC I-25 & E Prospect Rd Convenience Store with Fuel Sales	Kristin Turner 970-532-5891 kristin@tbgroup.us	This is a request to develop a convenience store with fuel sales at the northwest corner of the I-25 and E Prospect Rd interchange (parcel #8716400003). The ultimate square footage and number of parking spaces for the use is not determined at this time. Proposed access is taken	Planner: Clark Mapes Engineer: Dave Betley DRC: Brandy Bethurem Harras
	CDR210096		from SW Frontage Rd to the west. The site is directly north of E Prospect Rd and approximately .17 miles west of I-25. The property is within the General Commercial (CG) zone district and is subject to Administrative (Type 1) Review.	

# NWC I-25 & E Prospect Rd Convenience Store with Fuel Sales



These map products and all underlying data are developed for use by the City of Fort Collins for its internal purposes only, and were not designed or intended for general use by members of the public. The City makes on representation or warranty as to its accuracy, its microses, and in particular, its accuracy in their is the accuracy in their is accuracy in their interval in their accuracy in their interval interval is a scalar interval interva







CONCEPTUAL REVIEW:

### APPLICATION

#### **General Information**

All proposed development projects begin with Conceptual Review. Anyone with a development idea can schedule a Conceptual Review meeting to get feedback on prospective development ideas. At this stage, the development idea does not need to be finalized or professionally presented. However, a sketch plan and this application must be submitted to City Staff prior to the Conceptual Review meeting. The more information you are able to provide, the better feedback you are likely to get from the meeting. Please be aware that any information submitted may be considered a public record, available for review by anyone who requests it, including the media. The applicant acknowledges that they are acting with the owner's consent.

Conceptual Reviews are scheduled on three Thursday mornings per month on a "first come, first served" basis and are a free service. One 45 meeting is allocated per applicant and only three conceptual reviews are done each Thursday morning. A completed application must be submitted to reserve a Conceptual Review time slot. <u>Complete applications and sketch</u> <u>plans</u> must be submitted to City Staff on Thursday, no later than end of day, two weeks prior to the meeting date. Application materials must be e-mailed to <u>currentplanning@fcgov.com</u>. If you do not have access to e-mail, other accommodations can be made upon request.

At Conceptual Review, you will meet with Staff from a number of City departments, such as Community Development and Neighborhood Services (Zoning, Current Planning, and Development Review Engineering), Light and Power, Stormwater, Water/Waste Water, Advance Planning (Long Range Planning and Transportation Planning) and Poudre Fire Authority. Comments are offered by staff to assist you in preparing the detailed components of the project application. There is no approval or denial of development proposals associated with Conceptual Review. At the meeting you will be presented with a letter from staff, summarizing comments on your proposal.

\*BOLDED ITEMS ARE REQUIRED\* \*The more info provided, the more detailed your comments from staff will be.\* Contact Name(s) and Role(s) (Please identify whether Consultant or Owner, etc)

Business Name (if applicable)		
Your Mailing Address		
Phone Number	Email Address	
Site Address or Description (parcel	# if no address)	
Description of Proposal (attach add	itional sheets if necessary)	
Proposed Use	Existing Use	
Total Building Square Footage	S.F. Number of Stories	Lot Dimensions
Age of any Existing Structures		
Info available on Larimer County's We If any structures are 50+ years old, go		<u>sessor/query/search.cfm</u> f the structure are required for conceptual.
Is your property in a Flood Plain?	$\Box$ Yes $\Box$ No If yes, then at what	t risk is it?
Info available on FC Maps: http://gisw	eb.fcgov.com/redirect/default.aspx?la	ayerTheme=Floodplains.
Increase in Impervious Area (Approximate amount of additional bui	ilding, pavement, or etc. that will cove	S.F. er existing bare ground to be added to the site)
wetlands, large trees, wildlife, canals,	rounding land uses, proposed use(s), areas, water treatment/detention, dra irrigation ditches), utility line locations	existing and proposed improvements inage), existing natural features (water bodies, (if known), photographs (helpful but not drain now? Will it change? If so, what will

change?


TEMPORARY FULL MOVEMENT INTERSECTION TO BE MODIFIED TO RIGHT IN/ RIGHT OUT WITH NEXT PHASE OF DEVELOPMENT

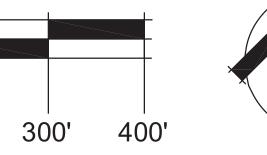
OAD

# Gateway at Prospect

**Convenience Store with Fuel Sales** OCT.1, 2021









444 Mountain Ave. | TEL 970.532.5891 Berthoud, CO80513 | WEB TBGroup.us