Conceptual Review Agenda

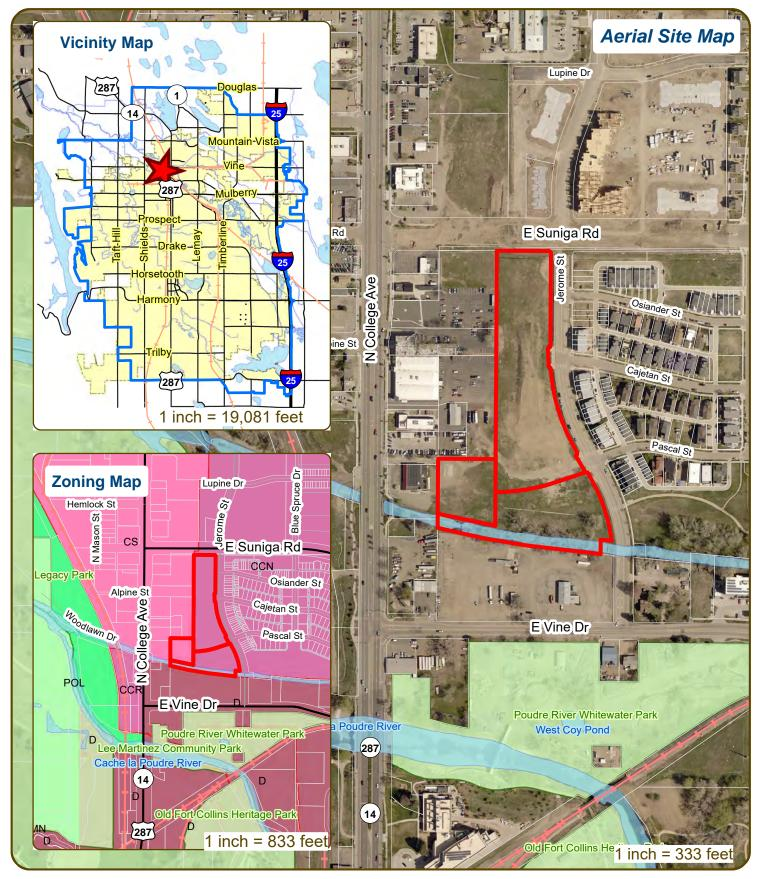
Schedule for 08/13/20

Meetings hosted via Zoom Web Conferencing

Thursday, August 13, 2020

Time	Project Name	Applicant Info	Project Description	
9:15	N College Ave and E Suniga Rd Mixed-Use Development CDR200059	Sam Coutts 970-224-5825 sam.coutts@ripleydesigninc.com	This is a request to develop three contiguous properties located near the corner of E. Suniga Road and N. College Avenue into a mixed-use project comprised of 3,000 square feet of commercial space and 212 dwelling units between three multi-family buildings. The site (parcel #'s 9701370001; 9701379310; 9701319002) is directly south of E. Suniga Road and directly west of Jerome Street. Future access will be Jerome Street to the east. The proposal includes 346 on-site parking spaces. The project is within the Community Commercial North College (CCN) and Service Commercial (CS) zone districts and is subject to Planning & Zoning Board (Type 2) Review.	Planner: Clark Mapes Engineer: Spencer Smith DRC: Todd Sullivan
10:15	738 Campfire Dr Extra Occupancy CDR200060	Johnathon Huynh 970-231-8435 johnnyhuynh.us@gmail.com	This is a request to convert an existing single-family dwelling into an extra occupancy rental house for at least four occupants at 738 Campfire Drive (parcel #8704305006). Access is taken from Campfire Drive to the west. The property is within the Low Density Mixed- Use Neighborhood (LMN) zone district and is subject to Administrative (Type 1) Review.	Planner: Will Lindsey Engineer: Marc Virata DRC: Tenae Beane
11:15	1107 W Drake Rd Drive-Thru ATM CDR200061	Aaron McLean 303-770-8884 aaronmclean@gallowayus.com	This is a request to construct a drive-thru ATM at 1107 W. Drake Road (parcel # 9727158001). Construction of the drive-thru ATM would require the removal of 8 existing parking spaces. Access is taken from S. Shields Street to the east and W. Drake Road to the north. The site is directly west and south of S. Shields Street and W. Drake Road (respectively). The site is zoned Neighborhood Commercial (NC) zone district and is subject to a Minor Amendment process.	Planner: Arlo Schumann Engineer: Morgan Stroud DRC: Tenae Beane

N College Ave & E Suniga Rd Mixed-Use Development



These map products and all underlying data are developed for use by the City of Fort Collins for its internal purposes only, and were not designed or intended for general use by members of the public. The City makes no representation or warranty as to its accuracy, timeliness, or completeness, and in particular, its accuracy in labeling or displaying dimensions, contours, property boundaries, or placement of location of any map features thereon. THE CITY OF FORT COLLINS MAKES NO WARRANTY OF MERCHANTABILITY OR WARRANTY FOR FITNESS OF USE FOR PARTICULAR PURPOSE, EXPRESSED OR IMPLED, WITH RESPECT TO THESE MAP PRODUCTS OR THE UNDERLYING DATA. Any users of these map products, map applications, or data, accepts same AS IS, WITH ALL FAULTS, and assumes all responsibility of the use thereof, and further covenants and agrees to hold the City harmless from and against all damage, loss, or liability arising from any use of this map product, in consideration of the City harmless information available. Independent verification of all data contained herein should be obtained by any users of these products, or underlying data. The City disclaims, and shall not be held liable for any and all damage, loss, or liability, whether direct indirect, or consequential, which arises or may arise from these map products or the use thereof by any person or entity.

E





CONCEPTUAL REVIEW:

APPLICATION

General Information

All proposed development projects begin with Conceptual Review. Anyone with a development idea can schedule a Conceptual Review meeting to get feedback on prospective development ideas. At this stage, the development idea does not need to be finalized or professionally presented. However, a sketch plan and this application must be submitted to City Staff prior to the Conceptual Review meeting. The more information you are able to provide, the better feedback you are likely to get from the meeting. Please be aware that any information submitted may be considered a public record, available for review by anyone who requests it, including the media. The applicant acknowledges that they are acting with the owner's consent.

Conceptual Reviews are scheduled on three Thursday mornings per month on a "first come, first served" basis and are a free service. One 45 meeting is allocated per applicant and only three conceptual reviews are done each Thursday morning. A completed application must be submitted to reserve a Conceptual Review time slot. <u>Complete applications and sketch</u> <u>plans</u> must be submitted to City Staff on Thursday, no later than end of day, two weeks prior to the meeting date. Application materials must be e-mailed to <u>currentplanning@fcgov.com</u>. If you do not have access to e-mail, other accommodations can be made upon request.

At Conceptual Review, you will meet with Staff from a number of City departments, such as Community Development and Neighborhood Services (Zoning, Current Planning, and Development Review Engineering), Light and Power, Stormwater, Water/Waste Water, Advance Planning (Long Range Planning and Transportation Planning) and Poudre Fire Authority. Comments are offered by staff to assist you in preparing the detailed components of the project application. There is no approval or denial of development proposals associated with Conceptual Review. At the meeting you will be presented with a letter from staff, summarizing comments on your proposal.

BOLDED ITEMS ARE REQUIRED *The more info provided, the more detailed your comments from staff will be.* Contact Name(s) and Role(s) (Please identify whether Consultant or Owner, etc)

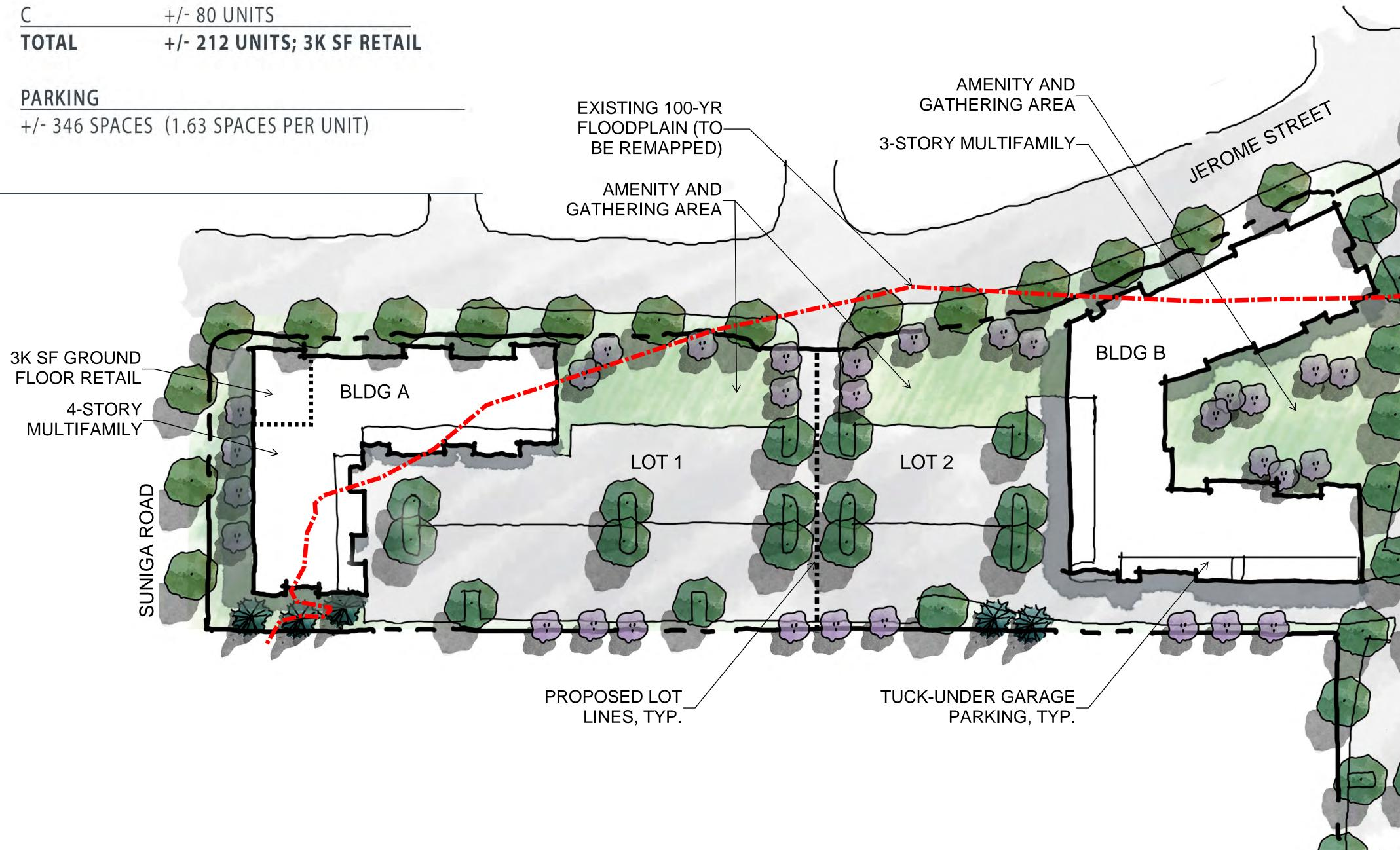
Business Name (if applicable)		
Your Mailing Address		
Phone Number	Email Address	
Site Address or Description (parcel	# if no address)	
Description of Proposal (attach addi	tional sheets if necessary)	
Proposed Use	Existing Use	
Total Building Square Footage	S.F. Number of Stories	Lot Dimensions
Age of any Existing Structures		
Info available on Larimer County's We If any structures are 50+ years old, goo		<u>ssessor/query/search.cfm</u> of the structure are required for conceptual.
Is your property in a Flood Plain?	□ Yes □ No If yes, then at what	at risk is it?
Info available on FC Maps: http://giswe	b.fcgov.com/redirect/default.aspx?l	ayerTheme=Floodplains.
Increase in Impervious Area (Approximate amount of additional buil	lding, pavement, or etc. that will cov	S.F. er existing bare ground to be added to the site)
wetlands, large trees, wildlife, canals, i	ounding land uses, proposed use(s) areas, water treatment/detention, dra rrigation ditches), utility line location:	, existing and proposed improvements ainage), existing natural features (water bodies, s (if known), photographs (helpful but not drain now? Will it change? If so, what will

change?

SITE DATA

BLDG. TYPE	QTY.
A	+/- 60 UNITS; 3K SF RETAIL
В	+/- 72 UNITS
С	+/- 80 UNITS

+/- 212 UNITS; 3K SF RETAIL



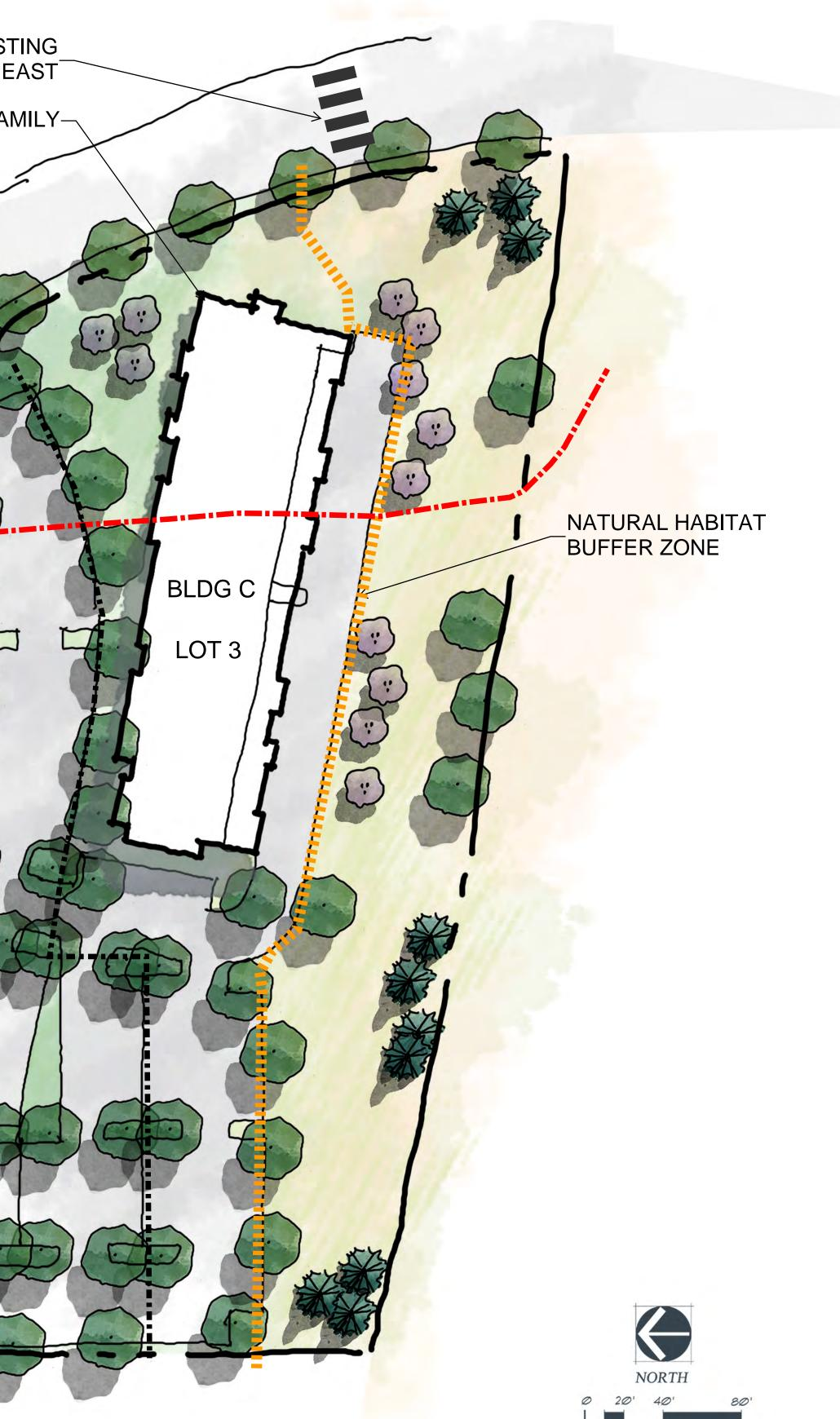




CONNECTION TO EXISTING TRAIL SYSTEM TO EAST

4-STORY MULTIFAMILY-

OLD TOWN NORTH - BLOCK 1



419 Canyon Ave., Suite 200 Fort Collins, Colorado 80521 970.224.5828 ripleydesigninc.com



Old Town North – Block One

Project Narrative

Introduction

Block One of Old Town North is 7.18 acres of undeveloped land on the west side of the existing Old Town North neighborhood, just east of North College Avenue and South of Suniga Road. It consists of three separate parcels, two of which were originally planned as Parcel B in the 2002 Old Town North Overall Development Plan. The third parcel is an extension west towards North College Avenue on the south end of the development. The proposed development contains approximately 3,000 square feet of commercial space and around 212 dwelling units between three separate multifamily buildings. The applicant's goal is to provide a highly energy efficient and sustainable product to the market.

<u>Site Plan</u>

The site plan attached with this application presents three multifamily buildings on three lots. All three buildings are shaped and oriented with effort to provide the most southern exposure to the buildings as possible. This helps passive solar heat gain and is paramount to accomplishing the high sustainability standard the applicant is striving for. Each building also provides tuck under garage parking on the ground level. The northern most building (Building A) is four stories tall and fronts Suniga Road and Jerome Street in an "L" shape with parking behind. The corner of Suniga and Jerome is anchored with ground floor commercial space, similar to the scale of the adjacent Kay's Place development across the street. The middle building (Building B) is three stories tall in a "U" shape and fronts Jerome Street. The southern building (Building C) is four stories tall in a straight line oriented east to west along the Lake Canal ditch.

The site has two vehicular access points from Jerome Street, aligning with Cajetan Street and Pascal Street. The 2002 ODP shows these streets being connected to North College Avenue, however after analyzing intersection separations along College and at redevelopment future along North College, it became clear those conceptual alignments are unlikely to happen. These are proposed to be private drive accesses and serve only this development. Vehicular circulation is provided in a loop between these access points and through ancillary parking lots. Pedestrian access will continue across the south side of the site from the existing trail along the ditch and open space in Old Town North to the east.

Over 30,000 square feet of useable open space is proposed between four green courts. Two are located along Jerome Street and divided between the northern access drive. A third green court is nestled in the space created by the "U" shaped Building B and the fourth is located along Jerome Street and extends to the north side of Building C. In Addition to these useable green spaces, over 50,000 square feet has been reserved along the south side of the development as a natural habitat buffer zone. All structures are at least fifty feet setback from the top of the slope of the ditch in this area.

MINIMAL RISK. PAINLESS PROCESS. BEAUTIFUL SPACES. o: 970.224.5828 | w: ripleydesigninc.com RIPLEY DESIGN, INC. | 419 Canyon Avenue, Suite 200 | Fort Collins, CO 80521



The transition of building heights and density from north to south is designed to keep neighborhood compatibility in mind while transitioning land use intensity towards the arterial corridor of College. By locating the three story building in the middles of the site and flanking the northern access drive with open space, the majority of the sight lines from the neighboring single family development open or less impeded.

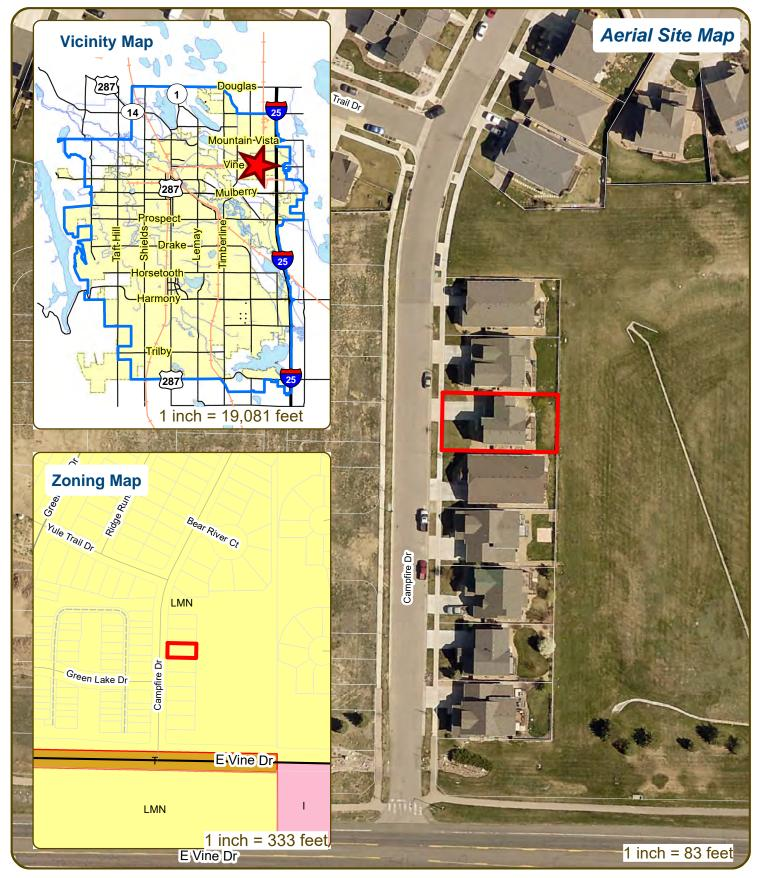
Drainage, Floodplain and Utilities

Water for the project will be provided by the City of Fort Collins using existing mains in both Jerome Street to the east and potentially Suniga to the north. No offsite improvements are anticipated for this site to be served. Sewer for the project will be provided by the City of Fort Collins using existing sewer mains adjacent to the site. No offsite improvements are anticipated. Stormwater will be routed through the site using swales and storm drains to the south end of the site where it will be treated and detained as needed before being conveyed to the east via existing storm infrastructure. All detention, water quality and LID requirements will be me with this project. Portions of the site lie within the 100-yr Poudre Floodplain. The project will create a grading design that elevates the site above the base flood elevation and regulatory floodplain elevations and will then complete a CLOMR/LOMR process to formally remove the site from the floodplain.

MINIMAL RISK. PAINLESS PROCESS. BEAUTIFUL SPACES. o: 970.224.5828 | w: ripleydesigninc.com RIPLEY DESIGN, INC. | 419 Canyon Avenue, Suite 200 | Fort Collins, CO 80521



738 Campfire Dr Extra Occupancy



These map products and all underlying data are developed for use by the City of Fort Collins for its internal purposes only, and were not designed or intended for general use by members of the public. The City makes no representation or warranty as to its accuracy, limeliness, or completeness, and in particular, its accuracy in labeling or displaying dimensions, contours, property boundaries, or placement of location of any map features thereon. THE CITY OF FORT COLLINS MAKES NO WARRANTY OF MERCHANTABILITY OR WARRANTY FOR FITNESS OF USE FOR PARTICULAR PURPOSE, EXPRESSED OR IMPLIED, WITH RESPECT TO THESE MAP PRODUCTS OR THE UNDERLYING DATA. Any users of these map products, map applications, or data, accepts same AS IS, WITH ALL FAULTS, and assumes all responsibility of the use thereof, and further covenants and agrees to hold the City harmless from and against all damage, loss, or liability arising from any use of this map product, in consideration of the City barmles in information available. Independent verification of all data contained herein should be obtained by any users of these products, or underlying data. The City disclaims, and shall not be held liable for any and all damage, loss, or liability, whether direct indirect, or consequential, which arises or may arise from these map products or the use thereof by any person or entity.







Development Review Guide – STEP 2 of 8

CONCEPTUAL REVIEW: APPLICATION

General Information

All proposed development projects begin with Conceptual Review. Anyone with a development idea can schedule a Conceptual Review meeting to get feedback on prospective development ideas. At this stage, the development idea does not need to be finalized or professionally presented. However, a sketch plan and this application must be submitted to City Staff prior to the Conceptual Review meeting. The more information you are able to provide, the better feedback you are likely to get from the meeting. Please be aware that any information submitted may be considered a public record, available for review by anyone who requests it, including the media. The applicant acknowledges that they are acting with the owner's consent.

Conceptual Reviews are scheduled on three Thursday mornings per month on a "first come, first served" basis and are a free service. One 45 meeting is allocated per applicant and only three conceptual reviews are done each Thursday morning. A completed application must be submitted to reserve a Conceptual Review time slot. <u>Complete applications and sketch</u> <u>plans</u> must be submitted to City Staff on Thursday, no later than end of day, two weeks prior to the meeting date. Application materials must be e-mailed to <u>currentplanning@fcgov.com</u>. If you do not have access to e-mail, other accommodations can be made upon request.

At Conceptual Review, you will meet with Staff from a number of City departments, such as Community Development and Neighborhood Services (Zoning, Current Planning, and Development Review Engineering), Light and Power, Stormwater, Water/Waste Water, Advance Planning (Long Range Planning and Transportation Planning) and Poudre Fire Authority. Comments are offered by staff to assist you in preparing the detailed components of the project application. There is no approval or denial of development proposals associated with Conceptual Review. At the meeting you will be presented with a letter from staff, summarizing comments on your proposal.

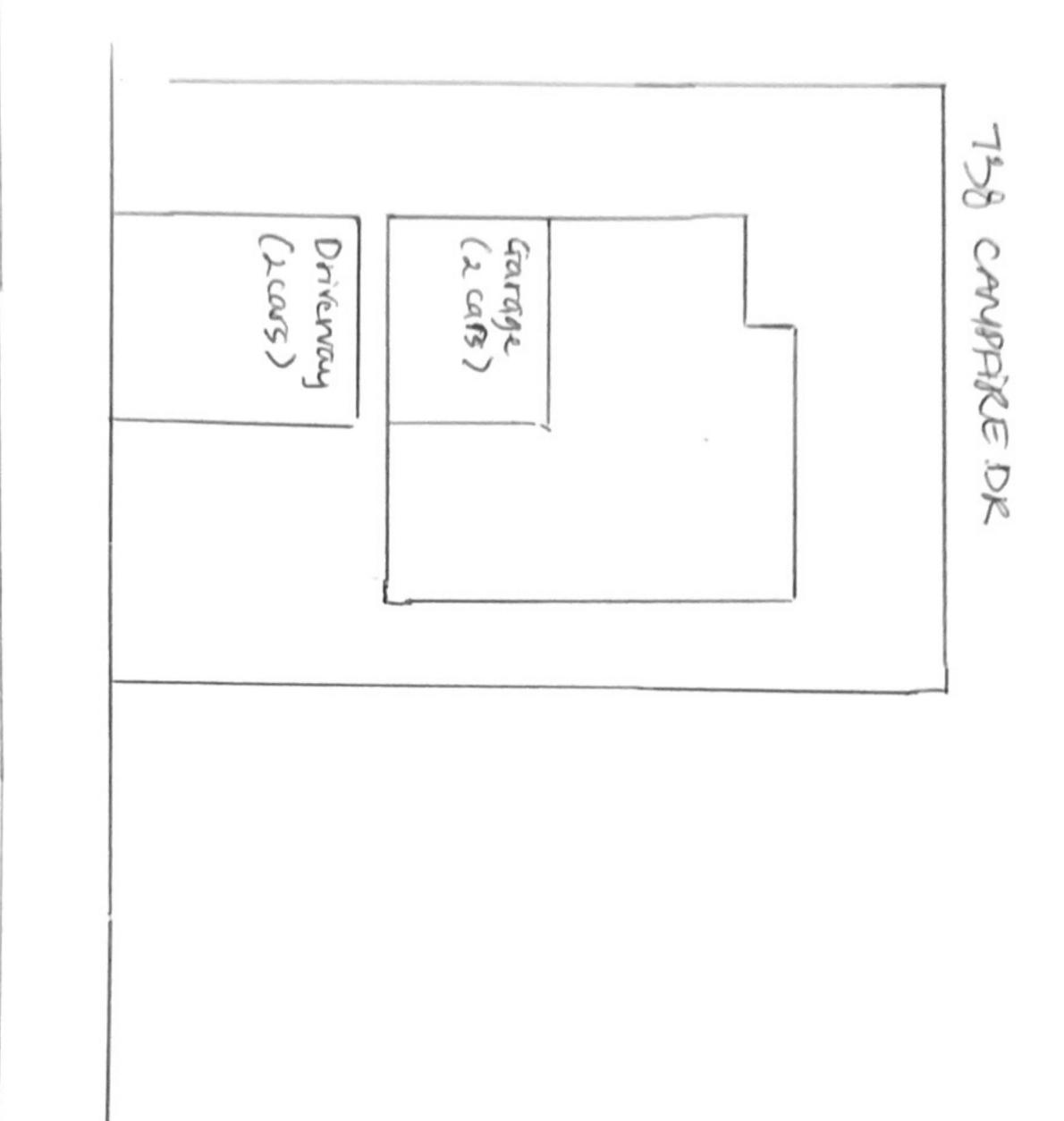
BOLDED ITEMS ARE REQUIRED *The more info provided, the more detailed your comments from staff will be.* Contact Name(s) and Role(s) (Please identify whether Consultant or Owner, etc)

JOHNATHON MINH HUYNH

Business Name (if applicable)

Todfollano AD and conceller at 255 201

Your Mailing Address 2908 Crasader of for Colling Co, 80329
Phone Number 970-231-8435 Email Address Johnnyhuynh. US @ gmail- com
Site Address or Description (parcel # if no address) 738 Campfire Dr
Fort Collins, UD 80524
Description of Proposal (attach additional sheets if necessary) I preed to have more than
3 people in my house to help them pay the rent easier. please
approve my application so no body has to move out. Thank you
Proposed Use <u>Rintal</u> Existing Use <u>Residency</u>
Total Building Square Footage 2309 S.F. Number of Stories 2 Lot Dimensions 5011 SqFE
Age of any Existing Structures
Info available on Larimer County's Website: http://www.co.larimer.co.us/assessor/query/search.cfm If any structures are 50+ years old, good quality, color photos of all sides of the structure are required for conceptual.
Is your property in a Flood Plain? Yes Mo If yes, then at what risk is it?
Info available on FC Maps: http://gisweb.fcgov.com/redirect/default.aspx?layerTheme=Floodplains.
Increase in Impervious Area S.F. (Approximate amount of additional building, pavement, or etc. that will cover existing bare ground to be added to the site)
Suggested items for the Sketch Plan: Property location and boundaries, surrounding land uses, proposed use(s), existing and proposed improvements (buildings, landscaping, parking/drive areas, water treatment/detention, drainage), existing natural features (water bodies, wetlands, large trees, wildlife, canals, irrigation ditches), utility line locations (if known), photographs (helpful but not required). Things to consider when making a proposal: How does the site drain now? Will it change? If so, what will change?
Community Development & Neighborhood Services – 281 N College Ave – Fort Collins, CO 80522-0580

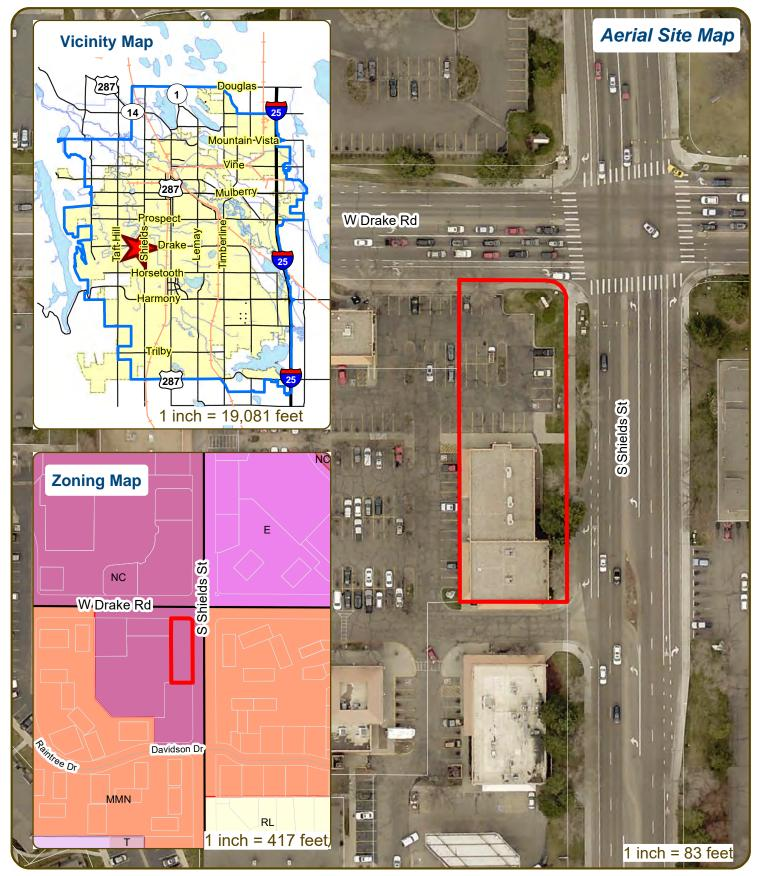


CAMPFIRE DR

E VINE DR

SKETCH PLAN OF 738 CAMPFIRE DR

1107 W Drake Rd Drive-Thru ATM



These map products and all underlying data are developed for use by the City of Fort Collins for its internal purposes only, and were not designed or intended for general use by members of the public. The City makes no representation or warranty as to its accuracy, timeliness, or completeness, and in particular, its accuracy in labeling or displaying dimensions, contours, property boundaries, or placement of location of any map features thereon. THE CITY OF FORT COLLINS MAKES NO WARRANTY OF MERCHANTABILITY OR WARRANTY FOR FITLESS OF USE FOR PARTICULAR PURPOSE, EXPRESSED OR IMPLIED, WITH RESPECT TO THESE MAP PRODUCTS OR THE UNDERLYING DATA. Any users of these map products, map applications, or data, accepts same AS IS, WITH ALL FAULTS, and assumes all responsibility of the use thereof, and further covenants and agrees to hold the City harmless from and against all damage, loss, or liability arising from any use of this map product, in consideration of the City having made this information available. Independent verification of all data contained herein should be obtained by any users of these products, or underlying data. The City disclaims, and shall not be held liable for any and all damage, loss, or liability, whether direct, indirect, or consequential, which arises or may arise from these map products or the use thereof by any person or entity.







Development Review Guide – STEP 2 of 8

S.F.

CONCEPTUAL REVIEW:

APPLICATION

General Information

All proposed development projects begin with Conceptual Review. Anyone with a development idea can schedule a Conceptual Review meeting to get feedback on prospective development ideas. At this stage, the development idea does not need to be finalized or professionally presented. However, a sketch plan and this application must be submitted to City Staff prior to the Conceptual Review meeting. The more information you are able to provide, the better feedback you are likely to get from the meeting. Please be aware that any information submitted may be considered a public record, available for review by anyone who requests it, including the media. The applicant acknowledges that they are acting with the owner's consent.

Conceptual Reviews are scheduled on three Thursday momings per month on a "first come, first served" basis and are a free service. One 45 meeting is allocated per applicant and only three conceptual reviews are done each Thursday morning. A completed application must be submitted to reserve a Conceptual Review time slot. Complete applications and sketch plans must be submitted to City Staff on Thursday, no later than end of day, two weeks prior to the meeting date. Application materials must be e-mailed to currentplanning@fcgov.com. If you do not have access to e-mail, other accommodations can be made upon request.

At Conceptual Review, you will meet with Staff from a number of City departments, such as Community Development and Neighborhood Services (Zoning, Current Planning, and Development Review Engineering), Light and Power, Stormwater, Water/Waste Water, Advance Planning (Long Range Planning and Transportation Planning) and Poudre Fire Authority. Comments are offered by staff to assist you in preparing the detailed components of the project application. There is no approval or denial of development proposals associated with Conceptual Review. At the meeting you will be presented with a letter from staff, summarizing comments on your proposal.

BOLDED ITEMS ARE REQUIRED *The more info provided, the more detailed your comments from staff will be.* Contact Name(s) and Role(s) (Please identify whether Consultant or Owner, etc)

Aaron McLean, Site Development PM (Consultant)

Business Name (if applicable) Galloway & Company, Inc.

Your Mailing Address 6162 S Willow Drive, Suite 320; Greenwood Village, CO 80111

Phone Number 303-770-8444 Email Address AaronMcLean@GallowayUS.com

Site Address or Description (parcel # if no address) 1107 W Drake Rd, Building E; Cimarron Plaza PUD Replat

Description of Proposal (attach additional sheets if necessary) Parking lot reconfiguration to install drive-up ITM kioski has an accessory use to the proposed Ent Credit Union business in building.

 Proposed Use
 commercial

 Total Building Square Footage
 8,080
 S.F. Number of Stories
 N/A
 Lot Dimensions
 N/A

Age of any Existing Structures building 1988, remodeled in 1996 per County Assessor

Info available on Larimer County's Website: http://www.co.larimer.co.us/assessor/guery/search.cfm If any structures are 50+ years old, good quality, color photos of all sides of the structure are required for conceptual.

Is your property in a Flood Plain?

Yes
No If yes, then at what risk is it?

Info available on FC Maps: http://gisweb.fcgov.com/redirect/default.aspx?laverTheme=Floodplains.

Increase in Impervious Area

(Approximate amount of additional building, pavement, or etc. that will cover existing bare ground to be added to the site)

Suggested items for the Sketch Plan:

Property location and boundaries, surrounding land uses, proposed use(s), existing and proposed improvements (buildings, landscaping, parking/drive areas, water treatment/detention, drainage), existing natural features (water bodies, wetlands, large trees, wildlife, canals, irrigation ditches), utility line locations (if known), photographs (helpful but not required). Things to consider when making a proposal: How does the site drain now? Will it change? If so, what will change?

