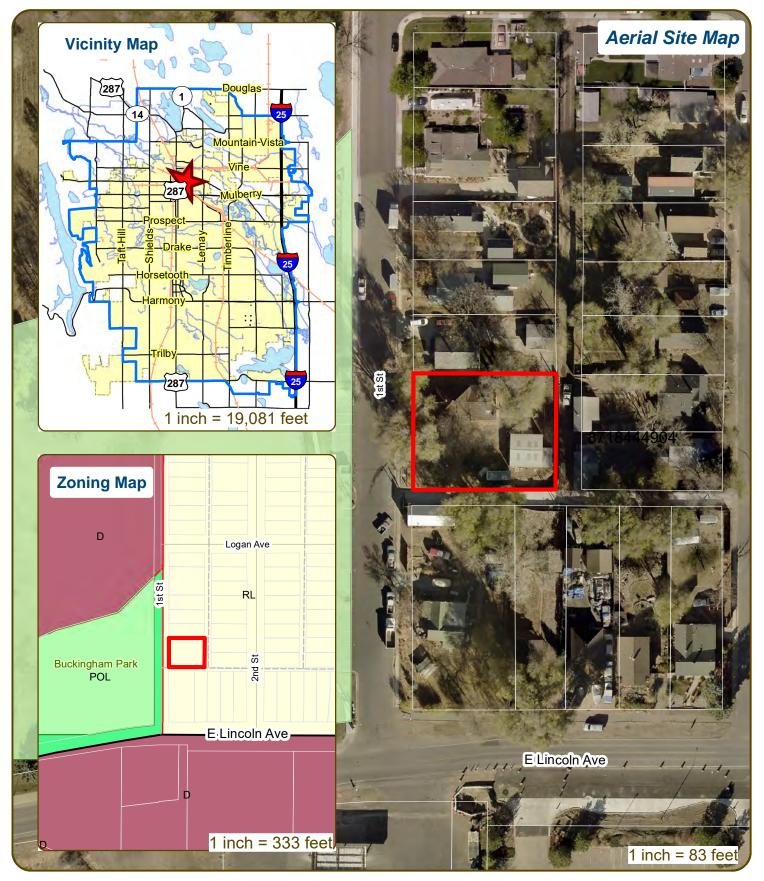
Conceptual Review Agenda

Schedule for 03/12/20

281 Conference Room A

Time	Project Name	Applicant Info	Project Description	
9:30	120 1st Street Single-Family CDR200018	Noah Bearisto 970-904-0486 noahbeairsto77@gmail.com	This is a request to develop a single-family detached structure at 120 1st Street (parcel #9712107022). Access is taken from 1st Street directly to the west and the alley directly to the south. The project is located approximately 1,400 feet north of Riverside Avenue, and approximately .50 miles south of E. Vine Drive. The property is within the Low Density Residential (RL) zone district and is subject to a Type 1 (Administrative) Review.	Planner: Jason Holland Engineer: Morgan Stroud DRC: Tenae Beane
10:15	Laporte Ave & S. Taft Hill Rd Single-Family CDR200019	Naomi Win 267-699-6621 naomi.win@gmail.com	This is a request to develop a single-family detached structure and an accessory structure with habitable space on an undeveloped parcel of land located on Laporte Avenue (parcel # 9709103009). Access will be taken from Laporte Avenue directly to the south. The project is located directly north of Laporte Avenue and approximately 1,500 feet west of S. Taft Hill Road. The property is within the Low Density Mixed Use Neighborhood (LMN) zone district and is subject to ¬Type 1 (Administrative) Review.	Planner: Sylvia Tatman-Burruss Engineer: Spencer Smith DRC: Todd Sullivan
11:00	1801 Rosen Drive Two- Family & Single-Family CDR200020	Ryan McBreen 970-409-3414 rmcbreen@norris-design.com	This is a request to construct 146 dwelling units (90 two- family dwelling units and 56 single-family detached) at 1801 Rosen Drive (parcel # 8607400010). Access is taken from Rosen Drive to the north and east. The site is approximately 1,300 feet west of S. Timberline Road and approximately 2,000 feet north of E. Trilby Road. The property is within the Low Density Mixed Use Neighborhood (LMN) zone district and is subject to ¬Type 1 (Administrative) Review.	Planner: Pete Wray Engineer: Marc Virata DRC: Brandy Bethurem Harras

120 1st Street Single-Family Detached



These map products and all underlying data are developed for use by the City of Fort Collins for its internal purposes only, and were not designed or intended for general use by members of the public. The City makes no representation or warranty as to its accuracy, imelness, or completeness, and in particular, its accuracy in labeling or displaying dimensions, contours, property boundaries, or placement of location of any map features thereon. THE CITY OF FORT COLLINS MAKES NO WARRANTY OF MERCHANTABILITY OR WARRANTY FOR FITNESS OF USE FOR PARTICULAR PURPOSE, EXPRESSED OR MPLIED, WITH RESPECT TO THESE MAP PRODUCTS OR THE UNDERLYING DATA. Any users of these map products, map applications, or data, accepts same AS IS, WITH ALL FAULTS, and assumes all responsibility of thuse thereof, and further covenants and agrees to hold the City harmless from and against all damage, loss, or liability arising from any use of this map product, in consideration of the City harmles information available. Independent verification of all data contained herein should be obtained by any users of these products, or underlying data. The City disclaims, and shall not be held liable for any and all damage, loss, or liability, whether direct, indexide, indexide access and argues from these map products or the use thered by any person or entity.





Fort Collins

Development Review Guide - STEP 2 of 8

CONCEPTUAL REVIEW:

APPLICATION

General Information

All proposed development projects begin with Conceptual Review. Anyone with a development idea can schedule a Conceptual Review meeting to get feedback on prospective development ideas. At this stage, the development idea does not need to be finalized or professionally presented. However, a sketch plan and this application must be submitted to City Staff prior to the Conceptual Review meeting. The more information you are able to provide, the better feedback you are likely to get from the meeting. Please be aware that any information submitted may be considered a public record, available for review by anyone who requests it, including the media. The applicant acknowledges that they are acting with the owner's consent.

Conceptual Reviews are scheduled on three Thursday mornings per month on a "first come, first served" basis and are a free service. One 45 meeting is allocated per applicant and only three conceptual reviews are done each Thursday morning. A completed application must be submitted to reserve a Conceptual Review time slot. <u>Complete applications and sketch</u> <u>plans</u> must be submitted to City Staff on Thursday, no later than end of day, two weeks prior to the meeting date. Application materials must be e-mailed to <u>currentplanning@fcgov.com</u>. If you do not have access to e-mail, other accommodations can be made upon request.

At Conceptual Review, you will meet with Staff from a number of City departments, such as Community Development and Neighborhood Services (Zoning, Current Planning, and Development Review Engineering), Light and Power, Stormwater, Water/Waste Water, Advance Planning (Long Range Planning and Transportation Planning) and Poudre Fire Authority. Comments are offered by staff to assist you in preparing the detailed components of the project application. There is no approval or denial of development proposals associated with Conceptual Review. At the meeting you will be presented with a letter from staff, summarizing comments on your proposal.

BOLDED ITEMS ARE REQUIRED *The more info provided, the more detailed your comments from staff will be.* Contact Name(s) and Role(s) (Please identify whether Consultant or Owner, etc) Jenna Bearsto (owner)

	Stephen Beairsto	(owner)	NoahBeairsto	(consultant) Keith Meyer	(consultant)
--	------------------	---------	--------------	-------------	---------------	--------------

Business Name (if applicable) _

Your Mailing Address 120 1st St Fort Collins, CO, 80524

Phone Number 970 904 0486 Email Address Noahbeausto 77@gmail.com

Site Address or Description (parcel # if no address) 9712107022

Description of Proposal (attach additional sheets if necessary) Build 2 story detached single family home with 4 bedrooms + 4 bathrooms

Proposed Use detached single family Existing Use Vacant

Total Building Square Footage 2060 S.F. Number of Stories 2 Lot Dimensions 50 x 127

Age of any Existing Structures <u>NA</u>

Info available on Larimer County's Website: <u>http://www.co.larimer.co.us/assessor/query/search.cfm</u> If any structures are 50+ years old, good quality, color photos of all sides of the structure are required for conceptual.

Is your property in a Flood Plain? Die Yes X No If yes, then at what risk is it? _____

Info available on FC Maps: http://gisweb.fcgov.com/redirect/default.aspx?layerTheme=Floodplains.

Increase in Impervious Area ______ S.F.

(Approximate amount of additional building, pavement, or etc. that will cover existing bare ground to be added to the site)

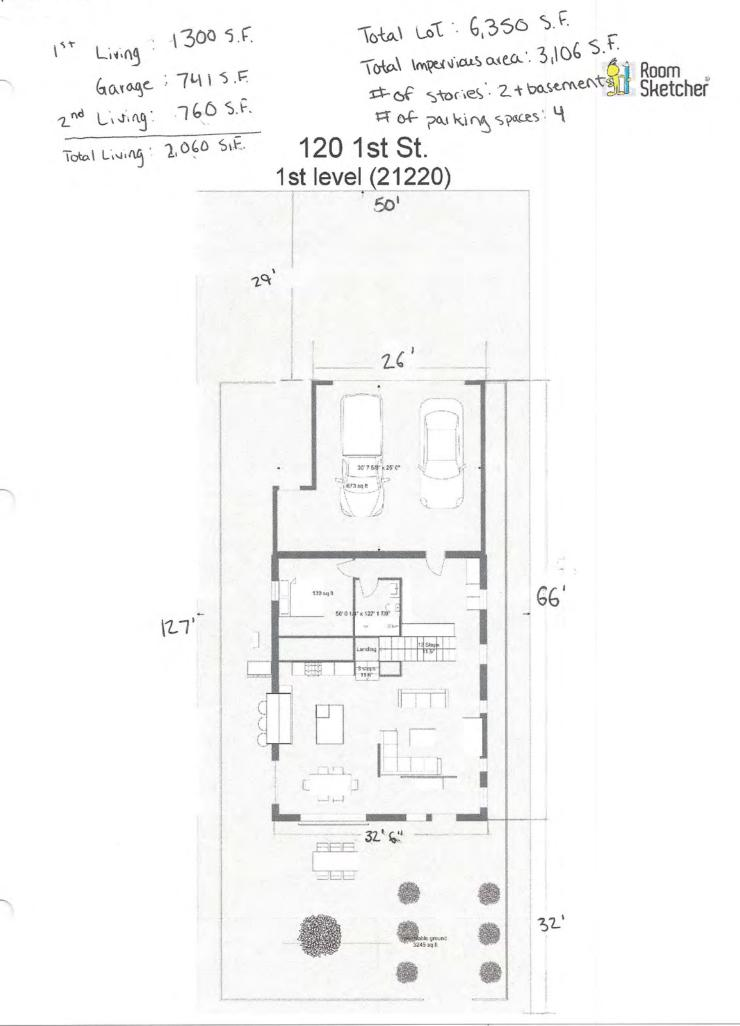
Suggested items for the Sketch Plan:

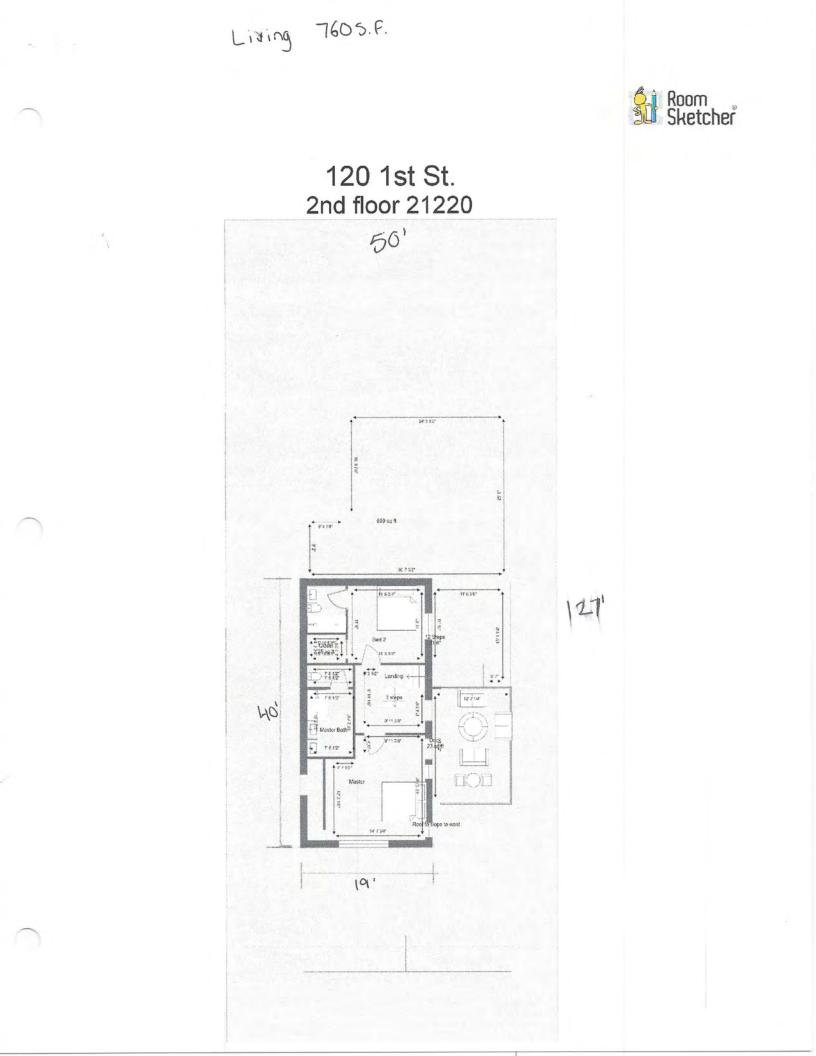
Property location and boundaries, surrounding land uses, proposed use(s), existing and proposed improvements (buildings, landscaping, parking/drive areas, water treatment/detention, drainage), existing natural features (water bodies, wetlands, large trees, wildlife, canals, irrigation ditches), utility line locations (if known), photographs (helpful but not required). Things to consider when making a proposal: How does the site drain now? Will it change? If so, what will change?

Community Development & Neighborhood Services - 281 N College Ave - Fort Collins, CO 80522-0580

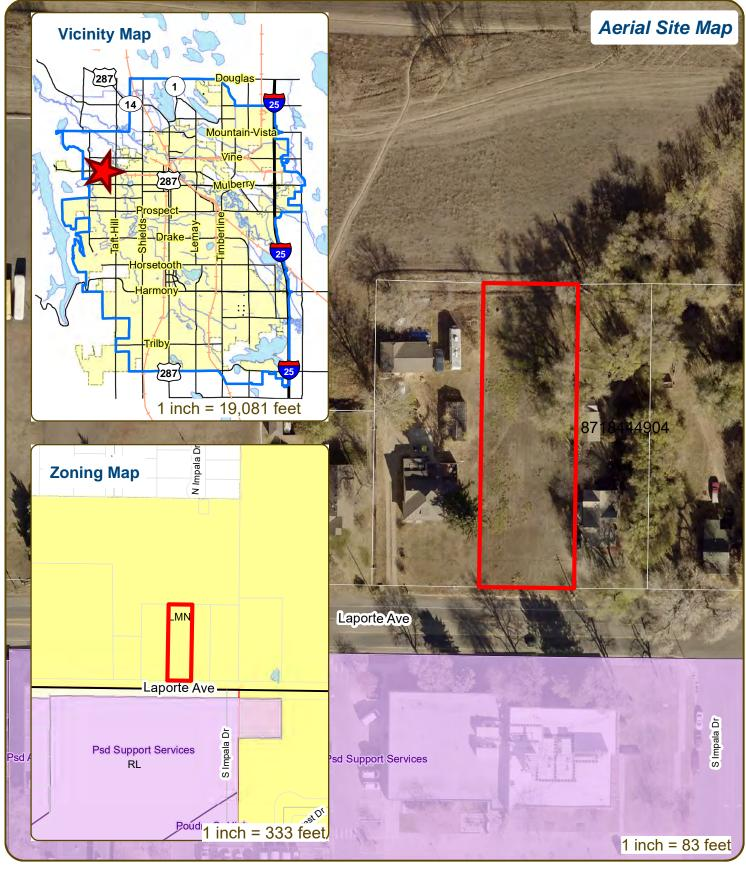


Parcel: 9712107022





W. Laporte Ave & S. Taft Hill Rd Single-Family Detached



These map products and all underlying data are developed for use by the City of Fort Collins for its internal purposes only, and were not designed or intended for general use by members of the public. The City makes no representation or warranty as to its accuracy, timeheness, or completeness, and in particular, its accuracy in labeling dimensions, contours, property boundaries, or placement of location of any map features thereon. THE CITY OF FORT COLLINS MAKES NO WARRANTY OF MERCHANTABILITY OR WARRANTY FOR FTINESS OF USE FOR PARTICULAR PURPOSE, EXPRESSED OR MIPLED, WITH RESPECT TO THESE MAP PRODUCTS OR THE UNDERLYING DATA. Any users of these map products, map applications, or data, accorbs same AS 15, WITH ALLTS, and assumes al responsibility of the use thereof, and further covenants and agrees to hold the City harmless from and against all damage, loss, or liability arising from any use of this map product, in an opticular, in a shall not be held liable for any and all damage, loss, or liability, whether direct, indirect, or consequential, which arises or may arise from these map products or the use thereof, and shall not be held liable for any and all damage, loss, or liability, whether direct, indirect, or consequential, which arises or may arise from these map products or the use thereof or entity.







CONCEPTUAL REVIEW:

APPLICATION

General Information

All proposed development projects begin with Conceptual Review. Anyone with a development idea can schedule a Conceptual Review meeting to get feedback on prospective development ideas. At this stage, the development idea does not need to be finalized or professionally presented. However, a sketch plan and this application must be submitted to City Staff prior to the Conceptual Review meeting. The more information you are able to provide, the better feedback you are likely to get from the meeting. Please be aware that any information submitted may be considered a public record, available for review by anyone who requests it, including the media. The applicant acknowledges that they are acting with the owner's consent.

Conceptual Reviews are scheduled on three Thursday mornings per month on a "first come, first served" basis and are a free service. One 45 meeting is allocated per applicant and only three conceptual reviews are done each Thursday morning. A completed application must be submitted to reserve a Conceptual Review time slot. <u>Complete applications and sketch</u> <u>plans</u> must be submitted to City Staff on Thursday, no later than end of day, two weeks prior to the meeting date. Application materials must be e-mailed to <u>currentplanning@fcgov.com</u>. If you do not have access to e-mail, other accommodations can be made upon request.

At Conceptual Review, you will meet with Staff from a number of City departments, such as Community Development and Neighborhood Services (Zoning, Current Planning, and Development Review Engineering), Light and Power, Stormwater, Water/Waste Water, Advance Planning (Long Range Planning and Transportation Planning) and Poudre Fire Authority. Comments are offered by staff to assist you in preparing the detailed components of the project application. There is no approval or denial of development proposals associated with Conceptual Review. At the meeting you will be presented with a letter from staff, summarizing comments on your proposal.

BOLDED ITEMS ARE REQUIRED *The more info provided, the more detailed your comments from staff will be.* Contact Name(s) and Role(s) (Please identify whether Consultant or Owner, etc)

Business Name (if applicable)		
Your Mailing Address		
Phone Number	Email Address	
Site Address or Description (parcel	# if no address)	
Description of Proposal (attach addi	tional sheets if necessary)	
Proposed Use	Existing Use	
Total Building Square Footage	S.F. Number of Stories	Lot Dimensions
Age of any Existing Structures		
Info available on Larimer County's Well If any structures are 50+ years old, goo		<u>ssessor/query/search.cfm</u> of the structure are required for conceptual.
Is your property in a Flood Plain?	□ Yes □ No If yes, then at what	at risk is it?
Info available on FC Maps: http://giswe	ab.fcgov.com/redirect/default.aspx?l	ayerTheme=Floodplains.
Increase in Impervious Area (Approximate amount of additional buil	lding, pavement, or etc. that will cov	S.F. er existing bare ground to be added to the site)
wetlands, large trees, wildlife, canals, in	ounding land uses, proposed use(s) areas, water treatment/detention, dra rrigation ditches), utility line location:	, existing and proposed improvements ainage), existing natural features (water bodies, s (if known), photographs (helpful but not drain now? Will it change? If so, what will

change?

Dear Conceptual Review board,

I'm making an offer on parcel # 9709103009, on LaPorte, and hoping to get city approval of my plans so I can go under contract. Im proposing to build a single-family residence for myself and my children, and possibly an ADU, for when my aging parents need to be taken in. My children's father lives not far from here and I'm hoping to stay as close as possible, since we co-parent. We looked at the parcel behind his house (The Farmstead parcels, immediately west of 35 S Taft Hill) but it was untenable to build on without triggering civil engineer work. Hence my interest in this parcel.

I'm currently working to get quotes from 3 construction and design/build firms in town, to finalize the schematics of what we might be able to do for my budget, but the details I'm submitting are my ideal.

- The house would be 2 storey with a single pitch roof (the 2nd storey will be on the highest side, the lower side would be 1.5 storey in height for open-plan living/kitchen space.
- Given my budget, I'm looking at about a 1700-2000 sq foot in total, the footprint of the first floor would be less than that. I'm open to discussion with the city on set-backs and easements necessary as per city code (I'm aware there's talk of widening sidewalks on LaPorte).
- The ADU would be a 1 bedroom 1 bathroom of about 400 sq ft.
- I would be building up some of the greenery around the perimeter, partly for optics, due to the development that is likely to happen behind this parcel, but also to beautify the area
- · I'm investigating cost of solar panels as I would prefer to do that
- · I would be interested in a driveway, leading out to LaPorte
- The parcel behind the house would be used as a yard for my kids and to grow vegetables, the parcel in front would just be beautified

Thank you for your time, hope to hear from you soon,

Naomi Win

267.699.6621 naomi.win@gmail.com

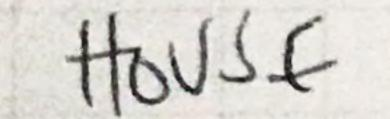
HONSE 03 BED, 1 FLEX ROOM, 2 BATH 0 N 1800 - 200052 ft HOURE O SOLAR PANELS O OPEN PLAN KITCHEN / LIVING

0 1 FAMILY, PRIMARY RESIDENCE

11/1

0 2 STOREY

O SET-FACLE NEGOTIABLE




ADU

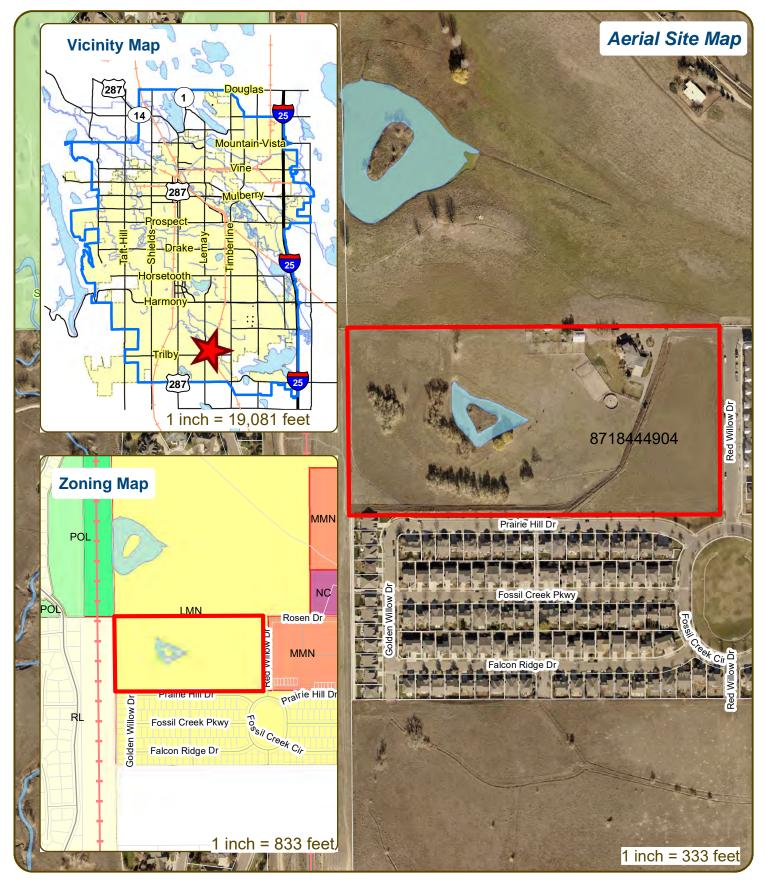
263

8×

8344



1801 Rosen Drive Single-Family Attached & Detached



These map products and all underlying data are developed for use by the City of Fort Collins for its internal purposes only, and were not designed or intended for general use by members of the public. The City makes no representation or warranty as to its accuracy, timelineses, or completeness, and in particular, its accuracy in labeling dimensions, contoxrs, property boundaries, or placement of location of any map features thereon. THE CITY OF FORT COLLINS MAKES NO WARRANTY OF MERCHANTABILITY OR WARRANTY FOR FTINESS OF USE FOR PARTICULAR PURPOSE, EXPRESSED OR MIPLIED, WITH RESPECT TO THESE MAP PRODUCTS OR THE UNDERLYING DATA. Any users of these map products, map applications, or data, accopts same AS 15, WITH ALLTS, and assumes all responsibility of the use thereori, and further overnamics and agrees to hold the City harmless from and against all damage, loss, or liability arising from any use of this map product, in consideration of the City for any and all further overnamics and agrees to hold the City harmless from and against all damage, loss, or liability arising from any use of this map product, in consideration of the City fangu made this information available. Independent verification of all data contained herein should be obtained by any users of these products, or underlying data. The City disclaims, and shall not be held liable for any and all damage, loss, or liability, whether direct, indirect, or consequential, which arises or may arise from these map products or the use thereof or entity.







Development Review Guide - STEP 2 of 8

S.F.

CONCEPTUAL REVIEW:

APPLICATION

General Information

All proposed development projects begin with Conceptual Review. Anyone with a development idea can schedule a Conceptual Review meeting to get feedback on prospective development ideas. At this stage, the development idea does not need to be finalized or professionally presented. However, a sketch plan and this application must be submitted to City Staff prior to the Conceptual Review meeting. The more information you are able to provide, the better feedback you are likely to get from the meeting. Please be aware that any information submitted may be considered a public record, available for review by anyone who requests it, including the media. The applicant acknowledges that they are acting with the owner's consent.

Conceptual Reviews are scheduled on three Thursday momings per month on a "first come, first served" basis and are a free service. One 45 meeting is allocated per applicant and only three conceptual reviews are done each Thursday morning. A completed application must be submitted to reserve a Conceptual Review time slot. <u>Complete applications and sketch plans</u> must be submitted to City Staff on Thursday, no later than end of day, two weeks prior to the meeting date. Application materials must be e-mailed to <u>currentplanning@fcgov.com</u>. If you do not have access to e-mail, other accommodations can be made upon request.

At Conceptual Review, you will meet with Staff from a number of City departments, such as Community Development and Neighborhood Services (Zoning, Current Planning, and Development Review Engineering), Light and Power, Stormwater, Water/Waste Water, Advance Planning (Long Range Planning and Transportation Planning) and Poudre Fire Authority. Comments are offered by staff to assist you in preparing the detailed components of the project application. There is no approval or denial of development proposals associated with Conceptual Review. At the meeting you will be presented with a letter from staff, summarizing comments on your proposal.

BOLDED ITEMS ARE REQUIRED *The more info provided, the more detailed your comments from staff will be.* Contact Name(s) and Role(s) (Please identify whether Consultant or Owner, etc)

Ryan McBreen (consultant)

Business Name (if applicable) Norris Design

Your Mailing Address 244 N. College Ave. # 130

Phone Number 970.409.3414 Email Address mcbreen@norris-design.com

Site Address or Description (parcel # if no address) 1801 Rosen Dr.

Description of Proposal (attach additional sheets if necessary) Proposed are 90 alley-loaded, single family detached homes and 56 alley-loaded, paired homes. Includes detention area, parks space, and trail connections as shown

on included plan. Propose to realign and pipe existing irrigation canal that bisects property.

Proposed Use Residential	Existing Use Single Family home, agricultural
Proposed Use Residential	Existing Use Ongle Family Home, agricultural

Total Building Square Footage ______ S.F. Number of Stories _____ Lot Dimensions _____

Age of any Existing Structures Existing home to be removed.

Info available on Larimer County's Website: <u>http://www.co.larimer.co.us/assessor/query/search.cfm</u> If any structures are 50+ years old, good quality, color photos of all sides of the structure are required for conceptual.

Is your property in a Flood Plain? D Yes INO If yes, then at what risk is it? _____

Info available on FC Maps: http://gisweb.fcgov.com/redirect/default.aspx?layerTheme=Floodplains.

Increase in Impervious Area ~50%

(Approximate amount of additional building, pavement, or etc. that will cover existing bare ground to be added to the site)

Suggested items for the Sketch Plan:

Property location and boundaries, surrounding land uses, proposed use(s), existing and proposed improvements (buildings, landscaping, parking/drive areas, water treatment/detention, drainage), existing natural features (water bodies, wetlands, large trees, wildlife, canals, irrigation ditches), utility line locations (if known), photographs (helpful but not required). Things to consider when making a proposal: How does the site drain now? Will it change? If so, what will change?



¹⁸⁰¹ ROSEN DRIVE | CONCEPTUAL LOTTING

02/25/2020



